

Optimizing Stream Crossing Barrier Removal for Salmon Restoration

Steve Tatko, Mike Burke, Sean Morrison, Christian Fox







Funding by NOAA
Atlantic Salmon Habitat Restoration Partnership Grant

Contents

- Introduction
- Optimization Study
- Results
- Next Steps

Today's Goals

- Overview process
- Preview uses of findings
- Offer lessons learned



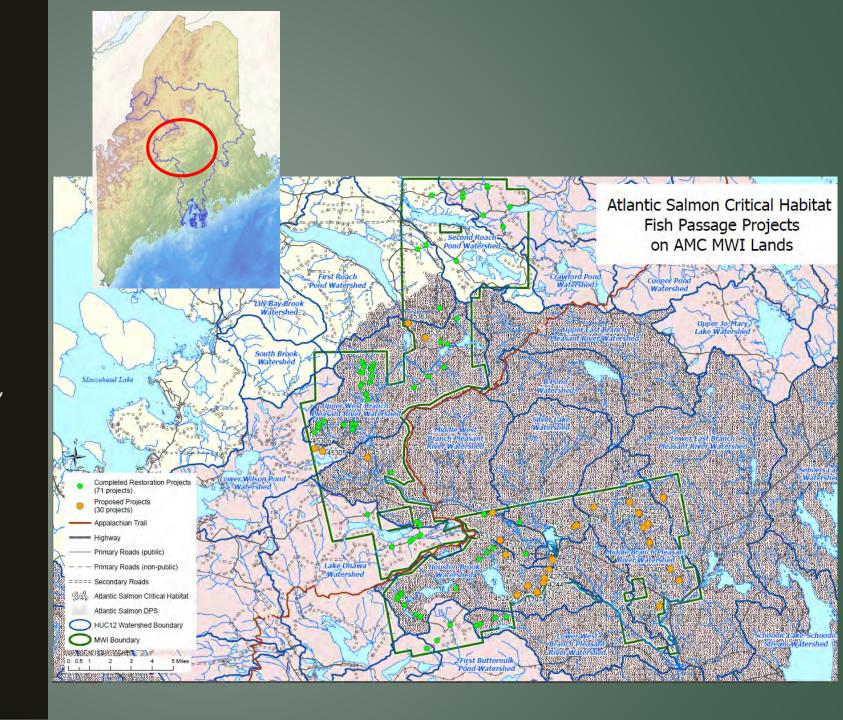
Introduction

- Meet the Team
 - Appalachian Mountain Club
 - Inter-Fluve
 - TNC
- Piscataquis Context
 - Watershed reconnected to sea
 - Predominantly private crossings
 - Priority Watershed for Atlantic Salmon
 - Some of the best Salmon habitat, but average passability at crossings is only 10%
 - Aging infrastructure
 - Native Brook Trout stronghold



The Optimization Study: Enabling Conditions

- Data availability: Maine stream crossing barriers database and prioritization
- AMC land acquisition efforts and watershed conservation goals
- Broad partner support (Fed, State, NGO, Private) for crossing replacement
- Need for tool to evaluate cost between priority projects



The Optimization Study: Desired Outcomes

- Provide decision-support tool; best deployment of resources
- Shape planning for future projects
 - Leverage unprecedented funding
 - Identify priority/focal systems early
 - Strengthen partnerships
- Heightened understanding of cost estimate





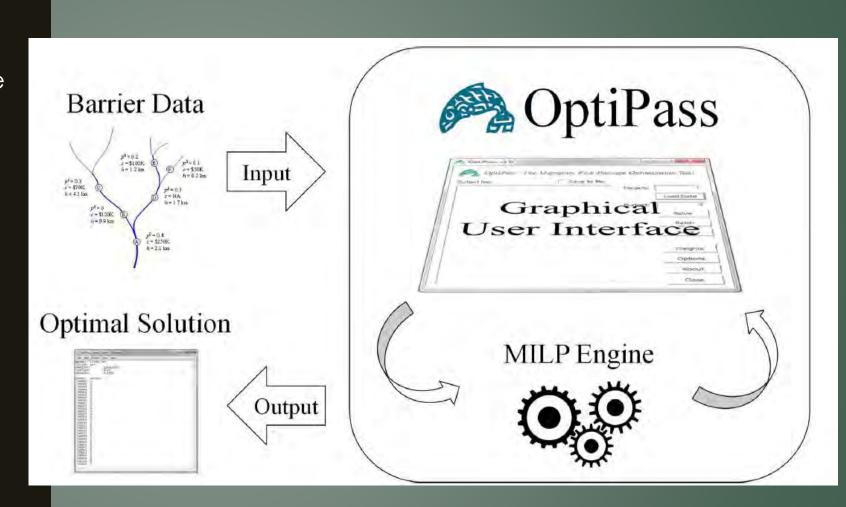
The Optimization Study: Process

- Meet with local municipalities
- Hone study parameters and datasets with local experts
- Evaluate OptiPass as the primary tool
- Collect and massage input data
- Conduct the study
 - Run scenarios and output format determined iteratively
 - Document workflow
 - Communicate results
- Groundtruth and evaluate optimized results for real-world implementation



The Optimization Study: OptiPass

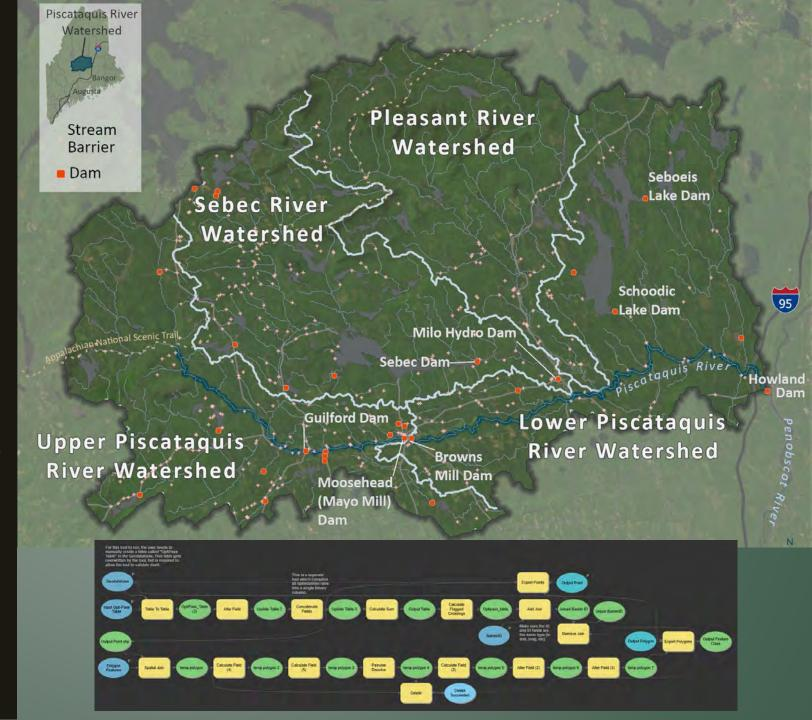
- Dedicated migratory fish passage optimization software
- Developed by Ecotelligence LLC
- Free for non-profit work; paid commercial license
- Limitations
 - No braided systems
 - Anadromous fish target; not potadramous species
 - Text based input/output
 - Binary pass /no-pass solution set
- Outputs
 - Optimized populations of barriers
 - Total-cost increments



OptiPass developed by Dr. Jesse O'Hanley, Ecotelligence LLC

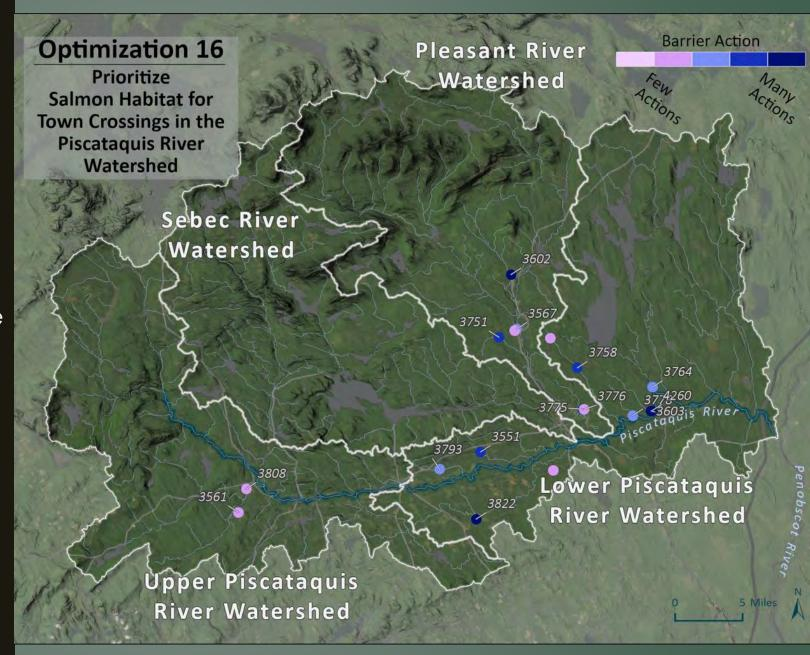
The Optimization Study: Data and Analysis

- Watershed-wide crossings database
- Salmon habitat and other stream parameters
- River network barrier relationship
- Cost estimate based on road type, bankfull width & contingency
 - Assembled cost database
- Optimizations run for a range of subbasin areas, road types, and habitat targets
- GIS tool developed to convert text file to shapefile; provide points for specific barriers, polygons to summarize barriers in an area



The Optimization Study: Results

- Identify barriers based on frequency of inclusion in optimized solution sets
- Populations of barriers maximizing salmon habitat for available budget
- Watershed- and subwatershed-scale optimizations for specific habitats and road types
- Crossing cost order-of-magnitude estimates



Next steps: Address Crossings

- Use study results to identify three municipally-owned crossings to replace
- Intersection of ecological value and infrastructure need
- Post processing and groundtruthing of results is key; many hours
- Share study results for partners
- Partial funding from NOAA Salmon Recovery Grant



Lessons Learned

- Input data accuracy and completeness is key
- Leave room for process adjustments
- Study Results already useful
 - Crossing cost estimate
- More left to refine
 - Optimized stream networks
 - Improved cost estimates
 - Need data on completed projects
- Partnerships are key
- Optimization is the beginning, not the end, of project selection

