Maine Cooperative Fish and Wildlife Research Unit *and*Department of Wildlife, Fisheries, and Conservation Biology
University of Maine



2023 Report to Cooperators



UNIT COOPERATORS



University of Maine



Maine Department of Inland Fisheries and Wildlife

United States Geological Survey



United States Fish and Wildlife Service



Wildlife Management Institute

Compiled and Edited by: Rena A. Carey and Joseph Zydlewski

Special thanks to Mark McCullough for allowing us to use his original pen and ink drawings throughout the report.

This report details the research objectives, procedures, and findings of numerous investigators. Since data contained may be preliminary and inconclusive, permission to reproduce or publish any of the contents of this report in any way is withheld pending specific authorization from the Leader, Maine Cooperative Fish and Wildlife Research Unit; and Chair, Department of Wildlife, Fisheries, and Conservation Biology.

To download a digital copy of this report, please visit: https://www1.usgs.gov/coopunits/unitDocuments/Maine/docs or https://umaine.edu/mainecoopunit/research/

Cover Photo: Maine Cooperative Fish and Wildlife Research Unit



MISSION STATEMENT 4
COOPERATORS AND PERSONNEL
GRADUATE EDUCATION
RESEARCH
FISHERIES & AQUATIC16
WILDLIFE & HABITATS33
INTEGRATED ECOLOGY56
PUBLICATIONS & PRESENTATIONS62



he Maine Cooperative Fish and Wildlife Research Unit (CFWRU) is uniquely suited to pursue research relevant to fish and wildlife conservation in northern ecosystems. Maine is the most heavily forested state in the Nation and is covered by numerous ponds, lakes, wetlands, streams, and rivers. Maine has an extensive coast line with a rich variety of habitats adjacent to one of the most productive marine areas of the world, the Gulf of Maine. Tourism and forest product industries are extremely important to Maine's economy and culture. These industries generate management challenges for fish and wildlife that require solutions based on sound science. The Maine CFWRU applies expertise in both terrestrial and aquatic ecology to State and Federal natural resource management priorities.

The primary objectives of the CFWRU are to: (1) facilitate and strengthen professional education and training of fisheries and wildlife scientists; (2) carry out research programs of aquatic, mammalian, and avian organisms and their habitats; and (3) disseminate research results through the appropriate media, especially peer-reviewed scientific articles. The educational and training objective is achieved through advisement of graduate students and their research projects, formal classroom instruction, and supervision of technicians and research associates conducting collaborative research with University staff. In addition, Unit personnel are involved with extension and technical assistance to cooperating agencies and to the general public.

The research program of the Maine CFWRU broadly reflects the needs of the cooperators. Funding in recent years reflects a diversity of studies. Priority research areas are: (1) ecological studies on species of State and Federal interest (e.g., amphibians, Atlantic salmon, brook trout, native pollinators, black bears);

(2) management and habitat-related studies with special reference to the effects of land and water-use practices (e.g., forest harvest, dams) on fish and wildlife; and (3) issues related to the effects of land management and forestry on aquatic and wetland systems, and fisheries management in Maine and northern New England.





he Maine Cooperative Fish and Wildlife Research Unit (Unit) and the University of Maine Department of Wildlife, Fisheries, and Conservation Biology (Department) have a tradition of summarizing the research accomplishments and activities in this annual report. It is an opportunity to look at the projects initiated, progress made and celebrate the completion of students' work. Without a doubt, the success of the Unit and the Department is linked to the hard work, persistence and abilities of our graduate students and post-doctoral associates. This document bears this out.

The Unit and the Department's shared mission is the role of mentorship and education. Our research is predominantly conducted as part of graduate degree programs or post-graduation development positions. The Unit and Department's footprint is significant. Our recent graduates are the next generation of leaders in the fields of fisheries, wildlife, and conservation biology. Without undue hubris, we pride ourselves in a legacy of past students who serve as university faculty, federal, state, and tribal agency scientists as well as non-governmental organization professionals. We are fortunate that those that have left our program often remain collaborators, colleagues, and allies.

It is, therefore, notable that we have lost two influential members of our community this past year. Joan Trial was a former PhD student of the Maine Unit who continued to serve fisheries students and graduates of the University as an influential mentor, committee member and collaborator for more than two decades. She set a high bar for performance and was a significant role mode, particularly for women in a male dominated field. It is perhaps fitting that her last advisory role in was for Erin Peterson's doctoral committee. Erin Peterson graduated in 2022 from the Department before serving in her dream job as a fisheries biologist in Washington State. Erin lost her life at the age of 31 doing what she loved. To learn more about two new awards established in their names, or to donate to either of them, please visit – https://umaine.edu/wle/alums/give-back-department/.

We have ample opportunity to celebrate our continued achievements at the University of Maine. During the past year, Unit and Department faculty mentored an impressive 47 graduate students and postdoctoral scholars (4 graduated in the last 12 months). Our graduate program continues to be active and attracts exceptional students. Our students, past and present, ably represent our academic and research programs locally, regionally, and internationally.

In these pages, you will see that we have continued our mission and our collaborations. We worked with scientists from State, Federal and Tribal agencies, universities, and non-governmental organizations on 37 research projects. These collaborative relationships have enabled us to pose research questions that are often strongly interdisciplinary to address the resource management information needs of our sponsors. A hallmark of our efficacy is our continued and demonstrated ability to advance science in wildlife and fisheries ecology, management, and conservation biology. We are also dedicated to cultivating new collaborations and each year we add new partnerships in support of our projects.

2023 has seen the influence of COVID slowly fade in the rear-view mirror. The Unit, Department and many of our partners continue to change with the times. After a long deliberate process, the College



renamed from "Natural Science, Forestry, and Agriculture" to "Earth, Life, and Health Sciences" to better reflect the College's role as a hub for discovery, education, and collaboration in the social, health, life, and environmental sciences. Within the halls of Nutting Hall, we celebrated the addition of Tristan Nuñez as Assistant Unit Leader in Wildlife, fully staffing the Maine Unit again. We are also excited about new staff changes at the Maine Department of Inland Fisheries and Wildlife, the U.S. Fish and Wildlife Service-Maine Field Office and the Wildlife Management Institute. We look forward to continuing to work with them to address their resource management information needs while we cultivate new collaborations.

While our communities have changed over this reporting period, our missions and our commitments to effective research and mentoring remain steady. We continue to do business in a way that underscores our commitment to the principles (and practice) of diversity, equity, and inclusion.

You can reach the investigators of the projects summarized in this report via contact information listed on the Unit (www1.usgs.gov/coopunits/Maine) or Department (www.umaine.edu/wle/) websites. We welcome your comments..



COOPERATING PERSONNEL

UNIVERSITY OF MAINE

- Dr. Kody Varahramyan, Vice President for Research and Dean of the Graduate School
- Dr. Diane Rowland, Dean, College of Earth, Life, and Health Sciences
- Dr. Erik J. Blomberg, Chair, Department of Wildlife, Fisheries, and Conservation Biology

MAINE DEPARTMENT OF INLAND FISHERIES AND WILDLIFE

Mr. James Connolly, Director, Bureau of Resource Management

U.S. FISH AND WILDLIFE SERVICE

Ms. Amanda Cross, Supervisor, Maine Field Office

U.S. GEOLOGICAL SURVEY

Jonathan R. Mawdsley, Chief, Cooperative Research Units Program

WILDLIFE MANAGEMENT INSTITUTE

Mr. Tony Wasley, President

UNIT PERSONNEL

SCIENTISTS

Christina A. Murphy, Assistant Unit Leader for Fisheries, and Assistant Professor of Wildlife Ecology

Tristan Nuñez, Assistant Unit Leader for Wildlife, and Assistant Professor of Wildlife Ecology Joseph D. Zydlewski, Unit Leader, and Professor of Fisheries Science

SUPPORT STAFF

Rena A. Carey, Administrative Support Supervisor Katherine Goodine, Administrative Specialist Molly Langlais-Parker, Administrative Specialist

UNIVERSITY OF MAINE COLLABORATORS

Department of Wildlife, Fisheries, and Conservation Biology

Erik J. Blomberg, Chair and Associate Professor
Aram J.K. Calhoun, Professor Emerita
Noah D. Charney, Assistant Professor
Stephen M. Coghlan, Jr., Associate Professor
Malcolm L. Hunter, Jr., Professor Emeritus
Jessica J. Jansujwicz, Assistant Research Professor
Cynthia S. Loftin, Associate Professor
Sabrina Morano, Assistant Professor
Alessio Mortelliti, Assistant Research Professor
Sydne Record, Associate Professor
Amber M. Roth, Associate Professor
Lindsay C.N. Seward, Instructor

School of Biology and Ecology

Allison Gardner, Assistant Professor
Jacquelyn L. Gill, Associate Professor
Erin K. Grey, Assistant Professor
Hamish S. Greig, Associate Professor
Michael T. Kinnison, Professor
Amanda J. Klemmer, Assistant Professor
Danielle L. Levesque, Assistant Professor
Brian J. McGill, Professor
José E. Meireles, Assistant Professor
Brian J. Olsen, Professor
Jasmine E. Saros, Professor

School of Earth and Climate Sciences

Andrew S. Reeve, Professor

School of Food and Agriculture

Pauline L. Kamath, Associate Professor

School of Forest Resources

Adam J. Daigneault, Assistant Professor
Shawn R. Fraver, Associate Professor
Daniel J. Hayes, Associate Professor
Nicole S. Rogers, Assistant Professor
Erin Simons-Legaard, Assistant Research Professor
Aaron R. Weiskittel, Professor

School of Marine Sciences

Kristina M. Cammen, Assistant Professor

Senator George J. Mitchell Center for Sustainability Solutions

Sanuel G. Roy, Research Associate Linda Silka, Senior Fellow

EXTERNAL COLLABORATORS

- Martin A. Briggs, Research Hydrologist, U.S. Geological Survey – Hydrogeophysics Branch
- Bayu Wisnu Broto, Forest Research and Development Institute, Makassar
- James M. Cook, Associate Professor; University of Maine, Augusta
- David Courtemanch, Freshwater Science and Policy Analyst, The Nature Conservancy
- Dolly L. Crawford, Associate Professor, Ashland University
- Susan L. Eggert, Research Aquatic Ecologist, U.S. Forest Service, Northern Research Station
- Danielle M. Frechette, Fisheries Biologist, Maine Department of Marine Resources
- Angela K. Fuller, Associate Professor and Unit Leader, NY Cooperative Fish and Wildlife Research Unit
- David C. Fulton, Professor and Assistant Unit Leader, Wildlife; MN Cooperative Fish and Wildlife Research Unit
- Nathan B. Furey, Associate Professor, University of New Hampshire
- Allyson K. Jackson, Associate Professor, Purchase College
- Walter Jakubas, Mammal Group Leader, Maine Department of Inland Fisheries and Wildlife
- Laura S. Kenefic, Research Forester and Principal Silviculturist, U.S. Forest Service, Northern Research Station
- John F. Kocik, Supervisory Research Fishery Biologist, NOAA Fisheries Service, Maine Field Station
- Susan J. Mazer, Professor, University of California, Santa Barbara
- Ernst B. Peebles, Associate Professor, University of South Florida
- David L. Perkins, Director, Richard Cronin Aquatic Resource Center, U.S. Fish and Wildlife Service
- Allison H. Roy, Assistant Unit Leader Fisheries, Massachusetts Cooperative Fish and Wildlife Research Uni

- Daniel S. Stich, Associate Professor, Statue University of New York College at Oneonta
- Wayne E. Thogmartin, U.S. Geological Survey, Upper Midwest Environmental Sciences Center
- David P.L. Toews, Assistant Professor, Pennsylvania State University
- Joan G. Trial, Retired, Maine Department of Marine Resources
- Junior A. Tremblay, Research Scientist, Environment and Climate Change Canada
- Shevenell Webb, Furbearer and Small Mammal Biologist, Maine Department of Inland Fisheries and Wildlife
- Linda J. Welch, Wildlife Biologist, US Fish and Wildlife Service
- John A. Young, Research Biologist, U.S. Geological Survey, Eastern Ecological Science Center

COLLABORATING AGENCIES AND ORGANIZATIONS

Alliance for Tompotika Conservation, Indonesia

Appalachian Mountain Joint Venture

Army Corps of Engineers

Atlantic Canada Conservation Data Center

Atlantic States Marine Fisheries Commission

Audubon North Carolina

Audubon Vermont

Bangor Beautiful

Bangor Water District

Baskahegan Company

Brunswick Topsham Land Trust

Canaan Valley National Wildlife Refuge

Cape Breton University

Collaborative Management Structure (CMS)

Connecticut Department of Energy and

Environmental Protection's Wildlife Division

Cooke Aquaculture

Cornell University - Cornell Wildlife Health Lab

Delaware Department of Natural Resources and Environmental Control

Delaware Division of Fish and Wildlife

Environment and Climate Change Canada

Fisheries and Oceans Canada

Fort Drum Natural Resources Branch

Garden Club of America

Georgia Department of Natural Resources

Golden-winged Warbler Working Group

Indiana University of Pennsylvania

International Joint Commission on the St. Croix Waterway

IUCN Save Our Species

Katahdin Forest Management, LLC

Katahdin Woods and Waters National Monument

Kentucky Department of Fish and Wildlife Resources

Kepulauan Togean National Park Agency, Indonesia

Knobloch Family Foundation

Louisiana Department of Wildlife and Fisheries

Maine Department of Inland Fisheries and Wildlife

Maine Department of Marine Resources

Maryland Department of Natural Resources

Maryland Wildlife and Heritage Service

Massachusetts Division of Fisheries and Wildlife

Massachusetts Division of Fisheries and Wildlife – Natural Heritage and Endangered Species

Missouri Department of Conservation

Morris Animal Foundation

National Oceanic and Atmospheric

Administration

National Park Service

National Science Foundation

National Science Foundation – Experimental Program to Stimulate Competitive Research

New Brunswick Museum

New Hampshire Department of Environmental Services

New Hampshire Natural Heritage Bureau

New Jersey Department of Environmental Protection

New Jersey Division of Fish and Wildlife

New Jersey Endangered & Nongame Species Program

New York Department of Environmental Conservation

New York Natural Heritage Program

New York State Museum

North Carolina Wildlife Resources Commission

Northeastern States Research Cooperative (NSRC)

Northern Arizona University

Northern New York Audubon Society

Orono Land Trust

Orono, Town of

Partners in Flight Eastern Working Group

Partnership for the Delaware Estuary

Passamaquoddy Tribe

Pelletier Brothers, Inc.

Pennsylvania Fish and Boat Commission

Pennsylvania Natural Heritage Program

Pennsylvania State University

Penobscot Indian Nation

Penobscot River Restoration Trust

Penobscot Valley Chapter of Maine Audubon Society

Rhode Island Department of Environmental Management

Road to Recovery

Rufford Foundation

COLLABORATING AGENCIES AND ORGANIZATIONS—CONT.

Saint Lawrence University - Department of Biology

Schoodic Institute

SELVA

Silvio O. Conte National Fish and Wildlife Refuge

South Carolina Department of Natural Resources

State University of New York – Cobleskill

State University of New York - Oneonta

The Mohamed bin Zayed Species Conservation Fund

The Nature Conservancy

The Nature Conservancy in Vermont

Timberdoodle Habitat Society

Topsham, Town of

U.S. Army, Fort Drum

U.S. Fish and Wildlife Service

U.S. Fish and Wildlife Service – Craig Brook National Fish Hatchery

U.S. Fish and Wildlife Service – Webless Migratory Game Bird Program

U.S. Forest Service

U.S. Geological Survey – Maine Cooperative Fish and Wildlife Research Unit

U.S. Geological Survey – Upper Midwest Environmental Sciences Center

University of Dartmouth

University of Florida - College of Marine Science

University of Maine

University of Maine - Climate Change Institute

University of Maine – Department of Wildlife, Fisheries, and Conservation Biology

University of Maine – eDNA CORE lab

University of Maine – Maine Agricultural and Forest Experiment Station

University of Maine – Maine Cooperative Forestry Research Unit

University of Maine – NRT Conservation Science

University of Maine – School of Biology and Ecology

University of Maine – School of Food and Agriculture

University of Maine - School of Forest Resources

University of Maine – Senator George J. Mitchell Center

University of Massachusetts Amherst

University of Minnesota-Duluth Natural

Resources Research Institute

University of New Brunswick

University of New Brunswick

University of New Hampshire - Department of Biological Sciences

University of Tennessee

Upper Mississippi/Great Lakes Joint Venture

Vermont Department of Environmental Conservation

Vermont Fish and Wildlife Department

Virginia Commonwealth University

Virginia Department of Wildlife Resources

Wabanaki Youth in Science Program

Wagner Forest Management

West Virginia Division of Natural Resources

West Virginia Highlands Conservancy

Yellow Lampmussel Working Group

Zoological Society for the Conservation of Species and Populations



GRADUATE COMMITTEE LEADERSHIP

Unit scientists served as major advisors or co-advisors for these students during the reporting period.

M	1111	nh	v
TAT	ul		LУ

Stevie Benson, MS (June 2022 – Present) Jillian Fedarick, PhD (January 2023 – Present) Guillermo Figueroa, PhD (January 2023 – Present) Edwin Njuguna, PhD (June 2022 – Present) Glenn Schumacher, PhD (January 2023 – Present) Daison Weedop, MS (September 2021 – Present)

Zydlewski

Ernest Atkinson, MS (September 2018 – May 2023)
Cody Dillingham, MS (September 2021 – Present)
Guillermo Figueroa, PhD (January 2023 – Present)
Melissa Flye, PhD (January 2020 – Present)
Emilie Hickox, MS (June 2020 – Present)
Lara Katz, MS (January 2021 – August 2023)
Lara Katz, PhD (September 2023 – Present)
Matthew Mensinger, PhD (January 2021 – Present)
Carolyn Merriam, MS (June 2022 – Present)
Rylee Smith, PhD (January 2021 – Present)
Sarah Vogel, PhD (September 2020 – Present)

RECENT GRADUATES AND CURRENT PURSUITS

Student, Degree, Curriculum Current Pursuits

Graduate Date
Advisor(s)



Ernest Atkinson, MS, Wildlife Ecology Maine Department of Marine Resources

May 2023 Joseph D. Zydlewski



Christopher Heilakka, MS, Ecology and Environmental Sciences

August 2023 Erik J. Blomberg



Lara Katz, MS, Wildlife Ecology PhD Student, University of Maine

August 2023 Stephen M. Coghlan, Jr./Joseph D. Zydlewski



Shawn Snyder, PhD Ecology and August 2023
Environmental Sciences Cynthia S. Loftin/Andrew S. Reeve
Postdoctoral Research Associate, University of Maine

CURRENT STUDENTS & POSTDOCS

Student, Degree, Curriculum	Advisor(s)
Deborah Alademehin, PhD, Wildlife Ecology	Stephen M. Coghlan, Jr.
Lizbeth Amador, PhD, Ecology and Environmental Science	sSydne Record
Stevie Benson, MS, Ecology and Environmental Sciences	
Liam Berigan, PhD, Wildlife Ecology	Erik J. Blomberg/Amber M. Roth
Ryan Brodie, MS, Ecology and Environmental Sciences	
Kylie Brunette, MS, Wildlife Ecology	Erik J. Blomberg/Amber M. Roth
Christy Carovillano, MS, Ecology and Environmental Science	ces Sabrina Morano/Adam J. Daigneault
Sarah Clements, Postdoctoral Associate	Erik J. Blomberg
Rachel Darling, PhD, Wildlife Ecology	Erik J. Blomberg/Amber M. Roth
Cody Dillingham, MS, Wildlife Ecology	Joseph D. Zydlewski
Adam Eichenwald, Postdoctoral Research Associate	Sydne Record
Kirstin Fagan, PhD, Wildlife Ecology	Erin Simons-Legaard
Jillian Fedarick, PhD, Ecology and Environmental Sciences	
Guillermo Figueroa, PhD, Wildlife Ecology	Christina A. Murphy/Joseph D. Zydlewski
Emily Filiberti, MS, Wildlife Ecology	
Melissa Flye, PhD, Ecology and Environmental Sciences	Joseph D. Zydlewski
Gabriela Franzoi Dri, PhD, Wildlife Ecology	Malcolm L. Hunter, Jr./Alessio Mortelliti
Harrison Goldspiel, PhD, Wildlife Ecology	Noah D. Charney
Emilie Hickox, MS, Wildlife Ecology	Joseph D. Zydlewski
Jessica Hightower, Postdoctoral Associate	
Brigit Humphreys, MS, Ecology and Environmental Science	es
Agus Jati, PhD, Wildlife Ecology	
Nina Kappel, MS, Wildlife Ecology	Sabrina Morano
Lara Katz, PhD, Wildlife Ecology	Erik J. Blomberg/Joseph D. Zydlewski
Ruhammah LaGarry, Master of Wildlife Conservation	Erik J. Blomberg
Megan Leach, MS, Wildlife Ecology	Aram J.K. Calhoun/Jessica J. Jansujwicz
James Longo, MS, Ecology and Environmental Sciences	
Carolina Luciani, Master of Wildlife Conservation	
Matthew Mensinger, PhD, Ecology and Environmental Sciences	Alessio Mortelliti/Joseph D. Zydlewski
Carolyn Merriam, MS, Wildlife Ecology	Joseph D. Zydlewski
Margaret Merz, PhD, Ecology and Environmental Sciences	
Marisa Monroe, MS, Ecology and Environmental Sciences	Noah D. Charney

CURRENT STUDENTS & POSTDOCS CONT.

Student, Degree, Curriculum	Advisor(s)
Edwin Njuguna, PhD, Wildlife Ecology	Cynthia S. Loftin/Christina A. Murphy
Kurt Ongman, MS, Ecology and Environmental Sciences	Amber M. Roth
Marcos Rodriguez, MS, Ecology and Environmental Sciences	Sydne Record
Ethan Royal, Postdoctoral Research Associate	Amber M. Roth
Glenn Schumacher, PhD, Wildlife Ecology	Christina A. Murphy
Isaac Shephard, Postdoctoral Research Associate	Sydne Record
Rylee Smith, PhD, Wildlife Ecology	Joseph D. Zydlewski
Shawn Snyder, Postdoctoral Associate	Joseph D. Zydlewski
Annie Oviedo Stupik, MS, Wildlife Ecology	Sabrina Morano/Pauline L. Kamath
Joel Tebbenkamp, PhD, Wildlife Ecology	Erik J. Blomberg/Daniel J. Harrison
Sarah Vogel, PhD, Ecology and Environmental Sciences	Cynthia S. Loftin/Joseph D. Zydlewski
Daison Weedop, MS, Wildlife Ecology	Christina A. Murphy
Ivy Yen, PhD, Ecology and Environmental Sciences	Alessio Mortelliti



to habitat qualities	18
Assessing the distribution and habitat of the bridle shiner, a minnow Species of Special Concern in Maine	19
Timber harvesting effects on the aquatic ecology of northern white-cedar lowlands	20
Characterizing the movement of two anadromous species through impounded habitats	21
Yellow Lampmussel Conservation Project	22
Food web impacts of alewife reintroduction	23
Beyond Recovery: A social-ecological approach to protected species conservation	24
Alewife approach and passage of Grand Falls and Woodland Dams on the St. Croix River	25
Does predation limit Atlantic salmon recovery?	26
Migration and management: How does habitat fragmentation affect the survival of migratory species in a perpetually changing environment?	27
Arctic Charr trophic variation: insights into the climate resilience of southern edge populations	28
Predatory and competitive interactions of juvenile Atlantic salmon and two predatory species in Maine Rivers	29



Impacts of dams on coast-wide and	regional abundances of River Herring and
American Eels	30
taaki aaki aa walaki aa ah ia a laakiaa	Sich coccuellance and food web atmost was
investigating relationships between	in fish assemblages and food web structures31



Examining dispersal of point stocked Atlantic salmon fry relative to habitat qualities

- 1. Characterize the dispersal pattern of egg planted Atlantic salmon as a function of habitat characteristics.
- 2. Construct a GIS based tool to optimize stocking of egg planted Atlantic salmon by incorporating biotic and abiotic habitat characteristics in conjunction with dispersal patterns.

ABSTRACT: The Gulf of Maine Distinct Population Segment of Atlantic Salmon has suffered from habitat loss and exploitation over the last century. Hatchery supplementation has prevented the extirpation of the species, but stocking methods represent tradeoffs between survival, domestication, and logistics. Egg planting, the use of eyed embryos, maximizes natural rearing opportunities which can be important for adaptation. This method, however, is logistically demanding and requires significant labor over large spatial, but short temporal, scales dictated by the ontogeny of the fish. However, the survival and dispersal behavior of Atlantic Salmon fry immediately after emergence from eggs planted in artificial nests is poorly characterized. To address these uncertainties, we assessed spatial distribution of fry from egg planting among habitats of differing quality in three rivers in Maine (Narraguagus, Pleasant, and Machias). The dispersal of post-emergent fry planted as eyed eggs during the winters of 2019 and 2020 was observed during the first year of growth across several, two-kilometer reaches. There was little observed difference in abundance within reaches for each drainage, indicating substantial movements postemergence for some individuals. There were differences in abundance for reaches within drainages that corresponded to qualitative mean habitat scores derived from habitat suitability indices, with greater densities in habitat with greater scores. Higher densities were observed closer to planting sites with density diminishing with distance away from planting

sites. Larger fish were found further from planting locations. Size was greater in more thermally suitable reaches, but density was not affected by water temperatures.

These observed dispersal patterns of post-emergent fry were then applied to a suite of scenarios developed from a range of egg numbers and possible stocking locations to identify optimal combinations of stocking inputs and stocking locations of varying habitat quality that contribute to optimal Young of the Year (YOY) recruitment. These scenarios were then compared using Production Possibility Frontiers to identify the scenarios producing the greatest YOY recruitment. A model with total sites and total YOY production indicates the optimal egg planting scenario is to plant 4,000,000 eggs across 91 planting locations resulting in 55,301 YOY salmon. But when including a distance penalty to account for logistical constraints, the optimal scenario shifted to planting 2,000,000 eggs among 6 planting locations resulting in a total of 29,062 YOY. The benefit of not penalizing distance is that eggs are planted into more rearing habitat resulting in higher YOY production. However, logistically this may not be feasible given time constraints. Thus, identifying optimal planting locations within the constraints of a distance penalty maximizes YOY production in a more realistic framework.

Investigator: Ernie Atkinson

Advisors: Joseph D. Zydlewski (Advisor) Stephen M. Coghlan, Jr.

Joan G. Trial

Duration: January 2019—May 2023

Cooperators:

Maine Department of Marine Resources U.S. Fish and Wildlife Service – Craig Brook National Fish Hatchery

U.S. Geological Survey – Maine Cooperative Fish and Wildlife Research Unit





Assessing the distribution and habitat of the bridle shiner, a minnow Species of Special Concern in Maine

- Use standard fisheries techniques to assess the presence and absence of bridle shiners in waters where they have historically been observed.
- 2. Use environmental DNA techniques to assess the presence or probable absence of bridle shiner signal in areas with a) confirmed bridle shiner presence, b) high confidence absence, and c) unknown presence.
- Use GIS modeling to identify areas in Maine that have habitat characteristics consistent with the requirements of the species.

ABSTRACT: The bridle shiner (Notropis bifrenatus) is a small minnow species native to the eastern United States and southeastern Canada. The species is declining dramatically throughout most of its native range and has legal protection or concern status in thirteen states and two Canadian provinces. In Maine, the bridle shiner is listed as a Species of Special Concern and considered a Species of Greatest Conservation Need, partially because we lack a basic understanding of their status and distribution within the state. Bridle shiners have historically been found in southern and western Maine in densely vegetated, shallow habitats along the shorelines of streams and ponds. Surveys performed at sites where the shiners were once abundant have yielded very few or none of these fish. This project informed the Maine Department of Inland Fisheries and Wildlife on the status of the species in Maine and provides a foundation for future long-term monitoring of bridle shiner populations in the State.

We used a combination of both direct capture techniques and environmental DNA (eDNA) to locate bridle shiners. eDNA is increasingly being used to detect rare aquatic species such as bridle shiners because it is both highly sensitive and less invasive than direct capture. We designed a single-species primer-probe assay to detect bridle shiner DNA, then surveyed 32 sites with a record of historic bridle shiner occurrence. In addition to collecting eDNA samples

(2021-2022), we surveyed 29 sites using traditional seine netting techniques in 2021. In 2022, we used a preliminary habitat suitability model to select 46 locations with unknown bridle shiner presence to survey with eDNA. To refine eDNA methodology, we assessed trends in eDNA detection probability across seasons and compared DNA detection between three filter pore sizes. We rediscovered bridle shiner populations at 11 of 32 historically occupied sites and documented bridle shiners in four additional waterbodies. We determined that eDNA surveys were most effective in early or midsummer, and that larger filter pore sizes are a viable option for surveying bridle shiners.

Species distribution modeling (SDM) statistically associates species occurrence data with environmental variables to evaluate habitat suitability. We used an ensemble species distribution modeling (SDM) approach to identify both the current and historic range of the bridle shiner within Maine and New Hampshire. We also investigated how local habitat characteristics influenced bridle shiner presence using generalized linear models. Both historic site surveys and ensemble SDMs suggest that there has been a substantial loss of historic bridle shiner habitat in Maine (-62%) and New Hampshire (-46%). At the landscape scale, we found significant effects of forest type, catchment position, soil composition, elevation, and slope on bridle shiners. Within a site, bridle shiners were associated with areas that had a higher proportion of complex-leaved submerged aquatic vegetation and a lower proportion of persistent emergent and floating vegetation. We determined that both eDNA and seine net surveys are viable options for monitoring bridle shiners in Maine, and that such survey strategies can be used with species distribution models to focus future surveys and to identify areas of possible conservation, reintroduction, or restoration actions.

Investigator: Lara Katz (MS)

Advisors: Joseph D. Zydlewski (Co-Advisor) Stephen M. Coghlan, Jr., (Co-Advisor)


Michael T. Kinnison

Duration: January 2021—May 2023

Cooperators:

Maine Department of Inland Fisheries and Wildlife National Park Service New York State Museum U.S. Geological Survey – Maine Cooperative Fish and Wildlife Research Unit

University of Maine – Department of Wildlife, Fisheries, and Conservation Biology University of Maine – eDNA CORE lab Wabanaki Youth in Science Program



Timber harvesting effects on the aquatic ecology of northern white-cedar lowlands

- 1. Expand our understanding of northern whitecedar aquatic habitat and processes.
- 2. Determine how rates of aquatic leaf litter processing and decomposition rates vary between pit and mound microclimates.
- 3. Compare invertebrate biodiversity, assemblages, and biomass between harvested and control lowland sites.

Northern white-cedar lowlands in Maine are aquatic forest habitats that are managed as conventional timberlands. Although forests may appear dry during harvest periods, recent data has shown they can remain wetted in localized pits throughout the year and at times much of the forest may be flooded. Even from a terrestrial perspective, impacts of forestry operations on these ecosystems remain poorly understood. There remains a gap in the literature as to what types of aquatic biodiversity and processes these forests support and how those are impacted by forest management practices. Our research encompasses harvested and control stands in three working cedar forestlands in Maine. The goal of this research is to expand our understanding of the intermittent aquatic habitat and processes of northern white-cedar, with specific objectives to: 1) compare aquatic invertebrate biodiversity, assemblages, and biomass between harvested and control lowland sites; 2) determine how rates of aquatic leaf litter processing vary between hollow and hummock microclimates. Answering these questions will help to inform managers of the hidden biodiversity and processes that drive habitat functioning and will provide a basis for further research on aquatic ecosystem processes in these habitats.

Field work for the project began in fall 2022 with the deployment of leaf litter bags in wetted and dry areas along the forest floor in harvested and control stands at each site. These were deployed to measure both short and long-term decomposition rates. A subset of bags in each stand was collected at one week, followed

by one month post-deployment to capture the most immediate weight loss. Another subset of bags was collected approximately six months post-deployment, with plans to collect additional subsets one year and eighteen months post-deployment. Invertebrate sampling was conducted In June and August of 2023, with sample processing occurring concurrently. From these, we plan to compare between harvest and control stands at each study site.

Investigator: Stevie Benson (MS)


Advisors: Christina A. Murphy (Co-Advisor) Noah D. Charney (Co-Advisor)

Shawn R. Fraver Laura S. Kenefic Susan L. Eggert

Duration: August 2022—December 2024

Cooperators:

Baskahegan Company Northeastern States Research Cooperative (NSRC) U.S. Forest Service Wagner Forest Management





Characterizing the movement of two anadromous species through impounded habitats

- Characterize the movement and distribution of adult sea lamprey in the Penobscot River watershed using telemetry and eDNA
- 2. Build upon existing knowledge of passage efficacy for sea lamprey at each mainstem dam on the Penobscot River

Anthropogenic influences have dramatically altered the habitats used by diadromous fishes and have led to steep declines in global abundance. In contrast with their historical populations, native populations of sea lamprey currently exist in low abundance and have experienced widespread range contraction. The factors that have driven the declines of diadromous fishes include global climate change, overexploitation, and reduced river connectivity. Reduced connectivity, may be a natural result of the system's chemistry, temperature, velocity, and/or depth. However, the primary source of fragmentation is the widespread impoundment of rivers and streams by dams, culverts, and road-stream crossings

There are more than 40 rivers and streams in the Penobscot River basin that are thought to have historically been inhabited by sea lamprey. Radio telemetry provides invaluable information on the movement patterns of individual fish and the ability of these fish to pass anthropogenic structures. However, telemetry is often inadequate to provide comprehensive distribution information due to the significant costs associated with the intensive tagging and tracking. Telemetry is also unable to describe the occurrence of untagged individuals, precluding the detection of larvae that may be present in the system.

An alternative approach is an environmental (e)DNA survey, which can capture and detect trace amounts of DNA shed by a target species in water samples, even when the species occurs at low abundances. These surveys are widely used and have previously been used to detect sea lamprey adults and larvae in other

systems. Sea lamprey die after spawning and their larvae persist in the river for many years, so there is consistently eDNA present from their larvae and a large seasonal pulse post-spawn from carcasses and gametes.

We used a combination of telemetry and eDNA to assess the restoration pattern of this specie in the Penobscot River.

We are effectively using these two complementary methods to assess the movements and distribution of sea lamprey in the Penobscot River basin. We used radio telemetry to monitor the patterns of sea lamprey movements and their passage through dams, and to derive a minimum estimate of their distribution within the basin. The ability for sea lamprey to pass dams varied among years and sites. Sea lamprey passed the dams at Milford, Howland, and West Enfield in higher proportions than the average among Petromyzontiformes at fishways across the United States.

The success rates at Howland and West Enfield are likely due to the design of the bypasses at those dams (nature-like and vertical slot, respectively). Sea lamprey benefit greatly from bypass designs that allow fish to volitionally pass through fast-moving water with frequent resting pools and continuous access to the bottom of the channel (e.g., the vertical slot fishway at West Enfield Dam). Conversely, fishways with vertical steps and sharp corners are known to delay or prevent passage in other lamprey species. These attributes may contribute to the low passage rate we observed at Mattaceunk Dam's denil fishway. All data has been collected and the project is in the final stages of analysis and write up.

Investigator: Cody Dillingham (MS)

Advisors: Joseph D. Zydlewski (Advisor)

Erik J. Blomberg Danielle M. Frechette

Duration: September 2021—December 2024

Cooperators:

Maine Department of Marine Resources National Oceanic and Atmospheric Administration Penobscot River Restoration Trust The Nature Conservancy U.S. Geological Survey – Maine Cooperative Fish and Wildlife Research Unit



Yellow Lampmussel Conservation Project

- Determine how to best use freshwater mussel museum records and if they can be used to clarify temporal and spatial range dynamics of Yellow Lampmussel.
- 2. Determine local (Penobscot River, Maine) suitable habitat for Yellow Lampmussel and changes from dam removal.
- 3. Assess range wide habitat suitability of Yellow Lampmussel and determine regional patterns of habitat and host preferences.
- Create a freshwater mussel themed art mural to engage the local community about their value and explore the benefits and challenges of science art dynamics.

The Yellow Lampmussel is a federal at-risk freshwater mussel species with status ranging from apparently secure to presumed extirpated across its occupied range, Georgia to Nova Scotia. Because of the high variation of host and habitat preferences for this animal and its at-risk status, a range-wide review of its distribution, and drivers thereof, is needed to best inform conservation practices. I want to ask (and answer) the questions, "Where did the Yellow Lampmussel used to be?" "Where are they now?" and, "How do we get people to care?" These broad questions have informed the objectives of my project, in which I will delve into the Yellow Lampmussel's historical range, examine where they are now using side scan sonar and range wide modeling techniques, and then paint a mural depicting these animals hard at work keeping our rivers clean to invoke the support of the local community.

As of September 2023, I have compiled museum records for the Yellow Lampmussel and verified dubious records. I found a difference between historically occupied watersheds and contemporarily occupied watersheds, including regions in Quebec and Ontario that were part of Yellow Lampmussel's historical range. Additionally, I have collected mussel and fish distribution data from 37/38 organizations that I have contacted in order to make a range wide model.

https://sites.google.com/view/ylmwg/members/leadership-team

Investigator: Jillian Fedarick (PhD)

Advisors: Christina A. Murphy (Co-Advisor)

Sydne Record (Co-Advisor)

Allison H. Roy

David L. Perkins

Susan Smith

Duration: June 2023—May 2027

Cooperators:

Atlantic Canada Conservation Data Center Bangor Beautiful

Cape Breton University

Connecticut Department of Energy and Environmental Protection's Wildlife Division

Delaware Department of Natural Resources and Environmental Control

Delaware Division of Fish and Wildlife

Fisheries and Oceans Canada

Georgia Department of Natural Resources

Maine Department of Inland Fisheries and Wildlife

Maryland Department of Natural Resources

Maryland Wildlife and Heritage Service

Massachusetts Division of Fisheries and Wildlife

New Brunswick Museum

New Hampshire Department of Environmental Services

New Hampshire Natural Heritage Bureau

New Jersey Department of Environmental Protection

New Jersey Division of Fish and Wildlife

New Jersey Endangered and Nongame Species Program

New York Department of Environmental Conservation

New York Natural Heritage Program

New York State Museum

North Carolina Wildlife Resources Commission

Partnership for the Delaware Estuary

Pennsylvania Fish and Boat Commission

Pennsylvania Natural Heritage Program

Rhode Island Department of Environmental

Management

South Carolina Department of Natural Resources

U.S. Fish and Wildlife Service

University of Maine - Department of Wildlife,

Fisheries, and Conservation Biology

University of Massachusetts Amherst

University of New Brunswick

Vermont Department of Environmental Conservation

Vermont Fish and Wildlife Department

Virginia Department of Wildlife Resources

West Virginia Division of Natural Resources

Yellow Lampmussel Working Group



Food web impacts of alewife reintroduction

This project to improve the understanding of the ecological effects of alewife restoration at high density on the food webs of coastal lakes in Maine. To achieve this goal, the objectives are:

- 1. to assess the growth of Atlantic salmon in the presence-absence of alewife,
- to assess the diet overlap between YOY alewife and YOY Rainbow Smelt stocked at different densities,
- 3. to assess the effects of YOY alewife on primary consumers (i.e., zooplankton and littoral macroinvertebrates) size and community structure,
- 4. to assess the effects of alewife-derived nutrients on lake productivity,
- 5. to characterize the nutritional quality of alewife subsidies and the trophic guild associated with them.

In 2023, we established baseline conditions for Pleasant Lake and Schodic Lake to assess the impacts of alewife reintroduction on their food webs. We stocked approximately 400 hatchery-reared Atlantic salmon, each tagged with PIT tags to monitor their diet and biometrics over time. Comprehensive fish surveys were conducted using electrofishing, gill nets, seine nets, and minnow traps to collect biological samples, including caudal fin, muscle, and stomach contents. These samples were analyzed for stable isotopes to understand dietary habits and trophic relationships. Additionally, we carried out monthly environmental monitoring of the lakes, measuring nutrients, dissolved oxygen, temperature, chlorophylla, specific conductivity, photosynthetically active radiation, and pH, alongside with collection of littoral macroinvertebrates, and zooplankton.

Furthermore, in 2023 I wrote a review, that aims to synthesize, compare, and contrast the documented trophic interactions of alewife forms and lake food web components, highlighting knowledge gaps in how landlocked and anadromous alewife may uniquely influence lake food webs. Such information may guide future study directions and inform restoration actions.

The project was not funded to continue past 2023.

Investigator: Guillermo Figueroa-Munoz (PhD)

Advisors: Christina A. Murphy (Co-Advisor)

Joseph D. Zydlewski (Co-Advisor)

Duration: June 2022—December 2026

Cooperators:

Maine Department of Inland Fisheries and Wildlife



Beyond Recovery: A social-ecological approach to protected species conservation

- 1. Evaluate and compare the communication structure, experiences, and perceptions between the Atlantic Salmon Recovery Framework and the Collaborative Management Strategy. Identify areas of concern to contribute to finalizing the Atlantic salmon governance structure in Maine.
- 2. Characterize attitudes, perceptions, beliefs, and knowledge about Atlantic salmon, aquaculture, and the use of aquaculture for conservation.
- 3. Characterize public trust in natural resource management agencies.
- 4. Use expert elicitation to characterize national and regional conflict typologies for human-marine mammal interactions under NOAA jurisdiction.
- 5. Identify opportunities and barriers to proactive human-marine mammal conflict mitigation in NOAA's conservation planning process.

This interdisciplinary work explores several aspects of social-ecological systems through three separate case studies. In each case study we focus on a different component of coupled human-natural systems (governance, public and social systems, and humanwildlife interactions) involving protected species (Gulf of Maine Distinct Population Segment of Atlantic salmon; DPS and NOAA managed marine mammals). Following up on previous work, our team has partnered with Tribal, State, and Federal managers to evaluate the efficacy of the Collaborative Management Structure (CMS), the new collaborative governance structure for Atlantic salmon in Maine using communication network analysis and parallel research design. Upon restructuring the managing entities for the DPS decided to pursue a novel conservation approach utilizing conservation aquaculture. Since commercial aquaculture has been a controversial topic in Maine and across the globe, we will use a public questionnaire to explore public attitudes, perceptions,

knowledge, and trust in order to better understand community level support and opposition toward conservation aquaculture. We will explore human-wildlife interactions involving NOAA managed marine mammal species using expert elicitation. Through this exploratory approach we will identify regional and national conflict typologies which will serve as a reference tool for NOAA managers to prioritize mitigation efforts and share relevant resources.

Data has been collected and partially analyzed for the CMS case study and a manuscript is in progress. Data has been collected and partially analyzed for the public perceptions of conservation aquaculture case study. One manuscript comparing perceptions and beliefs between participants residing near the proposed conservation net pens and those residing in surrounding towns is in progress. Analysis has not begun on a second manuscript exploring the relationship between public trust and program support. Data collection for the human-wildlife interactions case study is currently in progress and facilitated workshops in each NOAA region are currently being planned.

Investigator: Melissa Flye (PhD)

Advisors: Joseph D. Zydlewski (Advisor)

Danielle M. Frechette Kristina M. Cammen Adam J. Daigneault

Duration: January 2020—December 2024

Cooperators:

Collaborative Management Structure (CMS)
Cooke Aquaculture
Maine Department of Marine Resources
National Oceanic and Atmospheric Administration
Penobscot Indian Nation
U.S. Fish and Wildlife Service
U.S. Geological Survey – Maine Cooperative Fish and
Wildlife Research Unit





Alewife approach and passage of Grand Falls and Woodland Dams on the St. Croix River

- Track adult alewife as they migrate upstream and downstream of Grand Falls and Woodland Pulp dams.
- 2. Asses approach & estimate passage rates of adult alewife at each dam.
- 3. Inform decision on new passage designs for both dams to improve fish passage.

The goal of Year 1 is to assess alewife approach and passage at Woodland Pulp and Grand Falls fishways using radio telemetry. In spring 2023 I set up six radio arrays, radio tagged upstream migrating adult alewife (n=230) and carried out biweekly data downloads. I processed detection data during fall 2022, using results to determine modifications to Year 2. The goal of Year 2 is to further understand approach and upstream and downstream passage at Woodland Pulp and Grand Falls fishways as well as downstream migration. Based on of results from Year 1, I determined additional array locations for 2023. Tagging methods and data collection were replicated for Year 2 for upstream (n=250 fish) and downstream (n=100) migration analysis. Data collection was completed by summer 2023. Data analysis will continue through to fall of 2024, with a target date of manuscript completion of fall 2024.

Both field seasons (2022 & 2023) have been completed with the successful tagging of 230 alewife for Year 1 and 350 for Year 2. All receivers recorded detections and all data has been uploaded. Analysis is ongoing.

Investigator: Emilie Hickox (MS)

Advisors: Joseph D. Zydlewski (Co-Advisor)
Danielle M. Frechette (Co-Advisor)

Christina A. Murphy

Duration: May 2022—December 2024

Cooperators:

International Joint Commission on the St. Croix Waterway

Maine Department of Inland Fisheries and Wildlife Maine Department of Marine Resources Passamaquoddy Tribe

The Nature Conservancy

U.S. Geological Survey – Maine Cooperative Fish and Wildlife Research Unit

University of Maine – Department of Wildlife, Fisheries, and Conservation Biology





Does predation limit Atlantic salmon recovery?

- 1. Infer patterns of predation mortalities of smolts in the Penobscot River using existing telemetry data
- 2. Assess predation mortality of migrating smolts in the Penobscot River by using an acoustic "predator tag"
- 3. Measure predation of smolts through direct event recording

Atlantic salmon have been culturally, economically and ecologically important. These fish have also been impacted by a suite of threats, and the Gulf of Maine DPS Atlantic salmon were added to the federal Species of Concern list in 1997 and the ESA list in 2000. In 2009, Atlantic salmon returning to the Gulf of Maine were included as a federally endangered species.

Anadromous Atlantic salmon hatch from eggs deposited in cold headwater streams where they develop into a small, territorial drift-feeding fish (parr). As territorial juveniles in freshwater, parr may compete for resources with native and introduced species. Smallmouth bass are notable as they were introduced into New England waters more than a century ago and have expanded into nearly every historical Atlantic salmon watershed. Where they overlap, bass may compete with salmon and populations may also suffer from direct predation.

The stream-dwelling parr undergoes a complex suite of behavioral, morphological and physiological changes resulting in a migratory smolt. The parr-smolt transition is a critical transitional stage in the life history of this species. Successful transition into the marine environment is thought to occur during a "window of opportunity," when physiological condition is optimal for survival. Poor synchrony can result in high mortality in the estuary or at sea. As smolts leave rearing habitats and migrate seaward, they encounter geomorphic barriers, changing flow, varying turbidity, and a gauntlet of predators. Atlantic salmon currently travel through waters with a diverse array of nonnative resident fishes, including brown trout,

largemouth bass, smallmouth bass, and northern pike. Migration is a time of high risk of predation. High mortality of smolts is often observed in the estuaries and near-coastal waters. This work is aimed at better characterizing the role predation may have during their early life history.

We completed our initial assessment of smolt predation risk in the main stem Penobscot River using acid-sensitive predation tags. This study is in press at the Canadian Journal of Fisheries and Aquatic Sciences as of September 2023.

Results from our 2022 tethering study in the Weldon Dam impoundment are being compiled. This study highlights the potential role of chain pickerel and smallmouth bass as a source of high mortality near dams, while also suggesting that risk varies in space and time.

We conducted a size-based assessment of predation risk for tethered and acoustic-tagged smolts in spring 2023. Preliminary data suggests smaller size smolts may be more susceptible to predation, particular after stocking.

We continue to organize 17 years of acoustic telemetry data in the Penobscot River. These data will be used to

develop models to characterize annual variation in survival for smolts moving through the Penobscot River Estuary.



Investigator: Matt Mensinger (PhD)

Advisors: Joseph D. Zydlewski (Co-Advisor)
Alessio Mortelliti (Co-Advisor)
John F. Kocik

Erik J. Blomberg

Duration: January 2021—May 2025

Cooperators:

Maine Department of Marine Resources National Oceanic and Atmospheric Administration U.S. Geological Survey – Maine Cooperative Fish and Wildlife Research Unit

University of Maine – Department of Wildlife, Fisheries, and Conservation Biology



Migration and management: How does habitat fragmentation affect the survival of migratory species in a perpetually changing environment?

- Identify areas of high mortality and delays for adult Atlantic salmon in the Penobscot and Machias Rivers.
- Characterize patterns of migration through the proportion of tagged fish that overwinter in freshwater after spawning, possible locations of overwintering, and the proportion of tagged fish that migrate out of the river directly after spawning.
- 3. Determine if there are physiological factors that affect the decision to overwinter, migrate directly after spawning, or survive.
- 4. Assess migration patterns survival to the ocean in a dammed (Penobscot) and undammed river (Machias) in Maine

The Atlantic salmon (*Salmo salar*) is an ecologically, economically, and culturally important species. Currently, the species is federally listed as Endangered and the heavily dammed Penobscot River is home to the largest run of Atlantic Salmon in the United States. Because the Penobscot run persists only with extensive hatchery support, conservation efforts have focused on first time returns rather than repeat spawning. As a result, post-spawn survival and behavior of downstream migrating Salmon are poorly characterized. In this study, we intend to assess downstream migration rates, overwintering habitat, site fidelity, and dam passage survival post-spawn Atlantic salmon.

Beginning in the fall of 2022, we are using acoustic telemetry to monitor two groups: 1) captive-reared adult fish from the Salmon for Maine's Rivers project and 2) post-spawn sea-run adults used for hatchery brood stock on the Penobscot River. Both groups will be released into the East Branch of the Penobscot River and their downstream progress and survival will be assessed.

In 2022, we successfully tagged and released 59 captive -reared fish from the Salmon for Maine's Rivers project into the Penobscot and Machias Rivers. In addition, we tagged 50 post-spawn sea-run fish and released them in the Penobscot river. Movement data from our acoustic receivers will be collected after retrieval in the late spring.

In 2023 we acoustically tagged and released smolt-to-adult supplemented fish into the Penobscot and Machias rivers during the summer and fall. We also released sea-run Atlantic salmon from Craig Brook National Fish Hatchery into the Penobscot river in the fall. In 2024, we wrapped up field work by collecting movement data from our winter receivers and deploying new summer receivers in both rivers. Field work wrapped up in August of 2023.

Investigator: Carolyn Merriam (MS)

Advisors: Joseph D. Zydlewski (Co-Advisor)
Danielle M. Frechette (Co-Advisor)

Allison Gardner

Duration: June 2022—September 2024

Cooperators:

Cooke Aquaculture

Katahdin Woods and Waters National Monument Maine Department of Marine Resources National Oceanic and Atmospheric Administration

Penobscot Indian Nation U.S. Fish and Wildlife Service

U.S. Fish and Wildlife Service – Craig Brook National Fish Hatchery

U.S. Geological Survey – Maine Cooperative Fish and Wildlife Research Unit

University of Maine

University of Maine – Department of Wildlife, Fisheries, and Conservation Biology





Arctic Charr trophic variation: insights into the climate resilience of southern edge populations

- 1. Characterize resource variability in Floods Pond, and oligotrophic Arctic Charr lake.
- 2. Characterize trophic variability exhibited by southern landlocked Arctic Charr in Maine lakes.
- 3. Clarify the direction and timing of ontogenetic dietary shifts in Maine Arctic Charr.
- 4. Develop a theoretical model describing relationships between habitat and community structure, and the trophic niches occupied by Arctic Charr.

Climate change threatens biodiversity and stability of aquatic ecosystems worldwide. Understanding a species capacity to adapt to change is helpful in identifying climate change resilient or threatened species. Importantly, a species ecosystem role is influenced by habitat characteristics and co-occurring species. Therefore, estimating species response to climate change requires an understanding of its environmental role in community context. Arctic Charr (*Salvelinus alpinus*) are a cold-water salmonid exhibiting several distinct trophic morphs (e.g., pelagic piscivorous, pelagic planktivorous, littoral generalist) although the species has limited warm water tolerance and is a poor direct interspecific competitor.

The southernmost populations of Arctic Charr occur in Maine lakes, where climate change is expected to alter resource and community structure (e.g., lake productivity may shift from pelagic to littoral habitat and species diversity patterns may change). We are investigating community structure, limnological characteristics, and food web structure (using stable isotope analysis) in several Maine Arctic Charr lakes to understand Arctic Charr trophic roles in ecosystem context. We are collaborating with researchers investigating Arctic Charr from perspectives of genetics, movement, habitat use, bioenergetics, and morphology, and will synthesize our insights to estimate long term viability of southern range Arctic Charr under predicted climate change scenarios.

Thus far, we have sampled Arctic Charr and cooccurring fishes and invertebrates in three Maine lakes: Floods Pond, Wadleigh Pond, and Long Pond. Monthly sampling is being conducted in Floods Pond to characterize patterns in resources (i.e., basal resources, invertebrates, and forage fishes) and abiotic habitat characteristics (i.e., water quality, water nutrients, and light attenuation). We conducted carbon and nitrogen stable isotope analysis on nine species of fishes as well as invertebrates and basal resources in Floods Pond to visualize seasonal food webs. Preliminary results suggest that Floods Pond Arctic Charr are top piscivore predators in the system, compete most directly with Brook Trout (Salvelinus fontinalis), and may be more dependent pelagic resources than most other Floods Pond fishes. We are continuing to process community, limnological, and stable isotope samples, and are using eye lens stable isotope analysis to construct individual trophic histories of Arctic Charr in each lake.

Investigator: Glenn T. Schumacher (PhD)

Advisors: Christina A. Murphy (Advisor)

Nathan B. Furey Michael T. Kinnison Jasmine E. Saros Ernst B. Peebles

Duration: January 2023—December 2026

Cooperators:

Bangor Water District

Maine Department of Inland Fisheries and Wildlife National Science Foundation – Experimental Program to Stimulate Competitive Research

U.S. Geological Survey – Maine Cooperative Fish and Wildlife Research Unit

University of Florida - College of Marine Science
University of Maine - Climate Change Institute
University of Maine - Department of Wildlife,
Fisheries, and Conservation Biology
University of Maine - School of Biology and Ecology
University of New Hampshire - Department of
Biological Sciences





Predatory and competitive interactions of juvenile Atlantic salmon and two predatory species in Maine Rivers

- 1. Estimate the population, growth and age structure of smallmouth bass and chain pickerel in the Weldon Headpond, an area of high migratory risk of the Penobscot River.
- 2. Estimate predator consumption rates to determine the predation risk in relation to variations in water temperature.
- 3. Create habitat suitability models for Atlantic salmon, smallmouth bass and chain pickerel in Maine river systems.
- 4. Create species distribution models of Atlantic salmon, smallmouth bass, and chain pickerel habitat in Maine rivers to estimate the probability of a species' occurrence.
- 5. Characterize the influence of climate change on Atlantic salmon, smallmouth bass and chain pickerel under climate change scenarios

A mark recapture study will be performed in in the Weldon Headpond to estimate population size of smallmouth bass and chain pickerel. After the mark recapture study, otoliths will be extracted and analyzed to estimate age and growth structure of smallmouth bass and chain pickerel. Habitat suitability models and species distribution models will be created using literature (depth, substrate, and habitat type) and modeled temperature to identify niche habitat characteristics, predict the likelihood of species occurrence and predict the theoretical distribution of species. Historic electrofishing data will be used in conjunction to assess the spatial and temporal overlap of species. Bioenergetic models will be used to estimate predator consumption rates in relation to variation in water temperature to estimate the risk of predation of juvenile salmon by smallmouth bass and

chain pickerel at various locations. Climate change models will be conducted and modeled temperature will be used to predict the influence of climate change scenarios on predation risk, habitat suitability and species distribution.

The mark-recapture study initiated in 2021 in the Weldon Headpond has been discontinued due to insufficient sample sizes. Consequently, species are now collected solely for otolith extraction, with sampling completed in the fall of 2023. In the absence of direct mark-recapture data, a smallmouth bass population estimate based on literature values has been integrated into a bioenergetics model. This model has been developed to evaluate the predatory risk posed by smallmouth bass to juvenile salmon during their seaward migration. Simulations will explore varying smolt populations to assess potential predation risk and predator swamping effects.

Habitat suitability index and species distribution models are being developed to identify underutilized habitats and areas of interspecies overlap. These models will help evaluate potential competition and predation risks. Habitat variables, along with modeled

water temperatures and historical electrofishing data, will inform these models. The analysis will incorporate both historical conditions and projected climate change scenarios to elucidate impacts on predation risk, habitat suitability, and species distribution.



Investigator:

Rylee Smith (PhD)

Advisors:

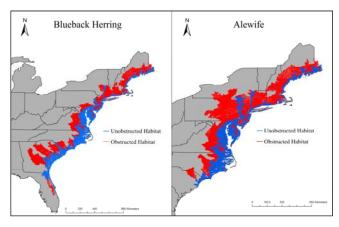
Joseph D. Zydlewski (Advisor) Christina A. Murphy Erik J. Blomberg Sydne Record Hamish S. Greig

Duration:

January 2021—July 2025

Cooperators:

Maine Department of Inland Fisheries and Wildlife Maine Department of Marine Resources National Oceanic and Atmospheric Administration U.S. Geological Survey – Maine Cooperative Fish and Wildlife Research Unit University of Maine – Department of Wildlife, Fisheries, and Conservation Biology



Impacts of dams on coast-wide and regional abundances of River Herring and American Eels

- 1. Estimate the current and historical extent of accessible freshwater habitat for Alewife, Blueback Herring and American Eel
- 2. Develop and parameterize Alewife, Blueback Herring and American Eel river-specific population models across their entire ranges

We will develop and parameterize Alewife, Blueback Herring and American Eel river-specific population models across their entire ranges. These models will be populated with estimates of region-specific life-history parameters, estimates of habitat (e.g., acres) and the dam landscape. Once developed, these models will be freely available to hydro practitioners for the use in planning for species conservation and recovery relative to hydropower at both local and regional scales. The challenges for developing the habitat and population model components vary greatly among these three species.

River-specific population models have been developed for Alewife and Blueback Herring. We have updated the Anadrofish R programming package to include habitat data generated for these two species. Results from our river-specific population models have contributed to the Atlantic States Marine Fisheries Commissions stock assessment for River Herring.

Investigators: Shawn Snyder (Postdoc)

Joseph D. Zydlewski Daniel S. Stich John A. Young Samual G. Roy

Duration: August 2023—January 2025

Cooperators:

Atlantic States Marine Fisheries Commission SUNY—Oneonta

U.S. Geological Survey – Maine Cooperative Fish and Wildlife Research Unit



Investigating relationships between fish assemblages and food web structures

1. Investigate the food webs of varying fish community compositions.

The lakes of Acadia National Park (ANP) have a diverse fish stocking history. This has provided an opportunity to study food webs with varying fish community compositions within a small geographic area. To understand trophic relationships within ANP lakes, carbon and nitrogen stable isotopes were collected from multiple trophic levels in five lentic systems, focusing sampling efforts on the fish community, their prey, and basal resources. Data from these sampling efforts will be analyzed using MixSIAR to produce both iso-space biplots and mixing models. In cooperation, iso-space plots and mixing models can display an entire food web and quantify the proportion a prey item contributes to a species' diet. We expect to reveal the niche opportunity each fish species is utilizing in their ecosystem and quantify competition, in the form of shared resources in ANP lakes. Understanding these trophic relationships will help us understand how fishes interact within a variety of community compositions.

In June 2022 Drs. Murphy and Jackson, three undergraduate students and I acquired all of the samples that I will be analyzing for the project. These samples were transported back to the lab for identification and sample processing. A majority of these samples were prepped for analysis and have been sent to the Stable Isotope Ratio Facility for Environmental Research (SIRFER) lab at the University of Utah. Just recently, the SIRFER lab sent back the results of their analyses on a portion of these samples. Sample preparation and analyses will be complete by June 2023 allowing me to begin data analysis and report writing.

All data has been collected and the project is in the final stages of analysis and write up.

Investigator: Daison Weedop (MS)

Advisors: Christina A. Murphy (Advisor)


Michael T. Kinnison Amanda J. Klemmer Allyson K. Jackson

Duration: September 2021—December 2023

Cooperators:

Maine Department of Inland Fisheries and Wildlife National Park Service Schoodic Institute







bats during an important life history phase (hibernation) in Maine	35
Scales of influence: Predicting plant phenological responses through multiple open-sourced data across the U.S.	36
American woodcock (<i>Scolopax minor</i>) migration ecology in eastern North America	37
Mapping overwintering distributions of four at-risk migratory forest birds under current (2012-2021) and future (2050) land use and climate scenarios	39
Assessing the impact of future forest management pathways on wildlife habitat conditions and species occupancy in Maine	40
Landscape-scale responses of marten populations to 30 years of habitat change in commercially managed landscapes of northern Maine	41
Estimating Golden-winged Warbler annual survival for integration with range-wide demographic modeling	42
Drivers of spatio-temporal dynamics in long-term studies of mammal and bird populations in Maine	43
Environmental DNA (eDNA) sampling in vernal pools	44
Change in climatically suitable breeding distributions reduces hybridization potential between Vermivora warbler	45
Effects of personality on cache pilferage and activity patterns in Maine's forest-dwelling small mammals	46



Developing an optimal monitoring program for the Endangered Togean Islands babirusa through the support of citizen scientists4	17
Engaging stakeholders in community driven wetland conservation	18
Birds, Trees, and Satellites: Modeling high-elevation spruce-fir forest patch dynamics to inform forestry practices and Bicknell's Thrush breeding habitat models4	19
Evaluating management methods to conserve a nesting tern colony on Petit Manan Island, ME5	50
Resource selection in a landscape of fear: effects of risk perception and personality on small mammal microhabitat use and seed choice5	51
BCG Model Upper Tana Watershed5	52
Habitat selection and early-life survival in hybridizing Vermivora warblers at Fort Drum, NY5	53
Drivers of space use and winter tick loads of moose in Maine	54
Ecological consequences of small mammal personality and land-use change on stress response, novel seed dispersal, vector-pathogen disease dynamics, and interspecific competition	5.5



Investigation of the importance of talus slopes and rock faces to *Myotis* bats during an important life history phase (hibernation) in Maine

- 1. Identify the spatial distribution of talus used by hibernating Myotis bats in Maine and evaluate characteristics of occupied talus sites.
- 2. Evaluate environmental factors (e.g., weather) that affect activity levels during winter.
- 3. Identify local-scale features within talus slopes that are used by hibernating Myotis Bats and evaluate methods for monitoring local use of talus.

ABSTRACT: In Maine, the decline of cave dwelling bats has been caused by the fungal disease commonly known as white-nose syndrome discovered in 2006. Northern long-eared bats (Myotis septentrionalis), little brown (Myotis lucifigus) and eastern tricolored bats (Perimyotis subflavus) have experienced 95% or greater population declines, and eastern small-footed (Myotis leibii) and big brown bats (Eptesicus fuscus) have also declined. In Maine, talus slopes, or piles of sloped rocks found at the base of cliffs, are widely distributed and past research has suggested talus as a potentially important, but previously unrecognized, class of hibernacula.

In Chapter 1, we collected passive ultrasonic acoustic recordings of bats during the Core Winter Period (December-February) at 43 talus slopes over two winters in Maine from 2017-2019, and performed a single-season occupancy analyses to evaluate the characteristics associated with detection and site presence. We found 34% of sites were occupied by Myotis spp. ($\Psi = 0.337 \pm \text{SE } 0.074$) with a nightly detection probability of 6% ($p = 0.062 \pm \text{SE } 0.008$). We found 30% of sites were occupied by little brown bats ($\Psi = 0.307 \pm \text{SE } 0.092$) with a nightly detection probability of 2% ($p = 0.024 \pm \text{SE } 0.006$). We found 17% of sites were occupied by eastern small-footed bats ($\Psi = 0.172 \pm \text{SE } .06$) with a nightly detection

probability of 5% ($p = 0.051 \pm \text{SE } 0.01$). We found 58% of sites were occupied by big brown bats ($\Psi = 0.584 \pm \text{SE } 0.076$) with a nightly detection probability of 12% ($p = 0.117 \pm \text{SE } 0.008$). We found 9% of sites were occupied by northern long-eared bats. The mean occupancy of northern long-eared bats based on an intercept-only model was $\Psi = 0.333$ ($\pm \text{SE } 0.315$), with an estimated nightly detection probability of 5% ($p = 0.005 \pm \text{SE } .005$). We provide information about site characteristics likely to predict bat presence at talus slopes during the winter period and suggest future work should evaluate whether the predictive value of these site characteristics hold true for other talus areas in Maine or eastern North America.

In Chapter 2, we assessed the use of passive ultrasonic acoustic receivers to determine bat presence on talus slopes during the winter, but information is lacking on appropriate acoustic sampling protocols during this time period. We used a network of passive ultrasonic acoustic receivers deployed during the Core Winter Period, we evaluated what is the minimum number of nights a detector needs to be deployed to determine species' presence with a high degree of certainty. We found that placing four detectors on a talus slope for 8 -45 nights (depending on species) provides $\geq 95\%$ confidence in detecting activity of little brown bats, eastern small footed bats, and big brown bats, given they were present at the site. Chapter 2 provides guidance to state and federal agencies as well as private landowners to better understand the presence of bats on the winter landscape at talus slopes.

Investigator: Christopher Heilakka (MS)

Advisors: Erik J. Blomberg (Advisor)

Walter Jakubas
Danielle L. Levesque
Shevenell Webb

Duration: September 2018—May 2022

Cooperators:

Maine Department of Marine Resources National Park Service





Scales of influence: Predicting plant phenological responses through multiple open-sourced data across the U.S.

- 1. Identify the challenges and potential of overcoming phenological data silos through data harmonization.
- 2. Quantify spatial scales of influence of climate, geodiversity, and urbanization variables to improve predictions of continent-wide flower phenology.
- Quantify temporal scales of influence of climate, geodiversity, and urbanization variables to improve near-term forecasts of continent-wide flower phenology.
- 4. Align community science and remotely sensed observations to predict full phenological phase occurrence.

Plant phenology is an important life history cycle with recurring budding, leafing, flowering and fruiting traits. Angiosperms provide important ecosystem functions and services that have both human and wildlife implications (e.g., agro-commercial dependencies, nutrient cycling). In the United States, the timing of flowering has found to be changing with a large portion of the country experiencing earlier onsets of spring. Shifts in these responses are not well understood at varying spatial and temporal scales, especially with a move towards continental scale studies. There are many different data types used to monitor plant phenology (e.g., herbarium, ecological networks, community science initiatives, remote sensing); however, rarely are these data harmonized limiting model predictions. Improving these predictions are vital towards understanding changes in ecosystem processes (e.g., carbon flux) and species interactions (e.g., pollinator synchrony) with rapid global change. The goal of this project is to better understand the scales of influence on phenological

responses to changing predictors across the United States, using open- and multi- sourced data. Data types of focus include herbarium specimens, long-term ecological networks, and community science initiatives. This project will build our knowledge of phenology responses at continental spatial extents and support continuing efforts to progress data harmonization.

A framework for harmonized phenology models has been drafted, pulling existing methods in macroecology (i.e., first objective). This will guide further data harmonization throughout the remainder of the objectives, outlining limitations and strengths. Data from digitized herbarium, the USA National Phenology Network, and the National Ecological Observatory Network have been acquired and cleaned (2013-2021). Three to ten focal species have been identified based on a minimum sample size requirement per year. The next course of action is to build species distribution models that focus on the phenophase status, to create probabilistic maps of flowering under different environmental conditions.

Investigator: Lizbeth Amador (PhD)

Advisors: Sydne Record (Advisor)

Jacquelyn L. Gill Susan J. Mazer José E. Meireles Tristan Nuñez

Duration: January 2023—August 2026

Cooperators:





American woodcock (Scolopax minor) migration ecology in eastern North America

- Evaluate American woodcock habitat ecology throughout their full annual cycle, including variability in breeding, stopover, and wintering habitat relationships and how these relationships change with geography and vary among age/sex classes.
- Assess migration ecology of woodcock breeding along a latitudinal gradient to evaluate differences in migration strategies and sources of variation in migratory behavior.
- 3. Evaluate mortality risk during woodcock migration, compare with risks experienced during non-migratory periods, and identify potentially important risk factors.
- Use a combination of genomic, isotopic, and GPS tracking methods to assess woodcock population and migratory connectivity throughout their range to inform management and better understand the species' ecology.
- Conduct a comprehensive study of woodcock spatial ecology in West Virginia, covering all 4 ecoregions

Migratory animals face numerous challenges as they traverse seasonally suitable habitats throughout the full annual cycle. Often times, migratory animals must traverse a foreign landscape and face many novel threats to which they are naïve. Migratory bird in particular face numerous challenges in human dominated landscapes facing both direct (e.g., cell towers, wind farms, buildings) and indirect (e.g., changing landscape, light pollution, feral cats) dangers.

The American Woodcock (Scolopax minor) is a migratory gamebird that has experienced prolonged declines through eastern North America. Woodcock breed from the south-eastern United State to southern Canada (March-October) and overwinter primarily in the southeastern United States and mid-Atlantic states

(November-February). We created the Eastern Woodcock Migration Research Cooperative (EWMRC) to capture and mark woodcock with GPS satellite transmitters throughout the breeding and wintering range.

We have deployed more than 600 GPS transmitters to track woodcock on their breeding grounds and during their migrations, and future deployments are planned over the coming years. Ultimately, we will investigate migratory phenology, routes, and connectivity, quantify survival, and evaluate how habitat quality, anthropogenic disturbance, and breeding and overwintering latitude influence these metrics.

As of October 1, 2023, we deployed 632 GPS transmitters on woodcock in 15 states and 3 Canadian provinces, providing data on 517 migration attempts and 405 full migratory paths. We have collected feather or blood samples from the majority of marked woodcock, which we will use to assess woodcock population structure via genomic and isotopic methods. The project has resulted in 1 completed PhD Dissertation, 1 Undergraduate Honors Thesis, with additional work in progress by 2 PhD students, 1 MS

Liam Berigan (PhD) **Investigators**

Rachel Darling (PhD) Kylie Brunette (MS)

Erik J. Blomberg (Co-Advisor) Advisors:

Amber M. Roth (Co-Advisor) Sarah Clements

October 2017—May 2026 **Duration:**

Cooperators:

Audubon Vermont

Canaan Valley National Wildlife Refuge Environment and Climate Change Canada Louisiana Department of Wildlife and Fisheries New Jersey Department of Environmental Protection New York Department of Environmental

Conservation

Penobscot Valley Chapter of Maine Audubon Society Silvio O. Conte National Fish and Wildlife Refuge South Carolina Department of Natural Resources State University of New York - Cobleskill The Nature Conservancy Vermont

Timberdoodle Habitat Society

U.S. Fish and Wildlife Service

U.S. Fish and Wildlife Service—Webless Migratory Game Gird Program

University of Maine

Vermont Fish and Wildlife Department

West Virginia Division of Natural Resources



student, and 1 postdoctoral researcher at UMaine, along with collaborators at the University of Rhode Island (1 PhD student) and SUNY-Brockport (1 MS student).

Our project would not be possible without the involvement of state and federal agencies, universities, and non-governmental organizations throughout eastern North America. For more information on the project, to read our annual report, or to follow woodcock during migration, visit woodcockmigration.org





Mapping overwintering distributions of four at-risk migratory forest birds under current (2012-2021) and future (2050) land use and climate scenarios

- Map current (2012-2021) wintering ground distributions using selected environmental variables from historical climate conditions (1970-2000 averages) and a multi-source species occurrence dataset.
- Map future (2050) wintering ground distributions under two climate scenarios (SSP 245 and SSP 585) and three global coupled climate models.

Many Nearctic-Neotropical migratory forest bird populations are under steep decline due to environmental stressors. In the Neotropics, land use and climate research suggest that major contributors of population decline are rapid deforestation and declines in food availability due to climate change. Recent projections of future breeding ground distributions highlight the need to understand the effects of climate and land use on migratory forest bird species and to expand projection modeling to the Neotropics. The goal of this research is to increase populations of declining Nearctic-Neotropical migratory bird species by using projections of current and future distributions to inform near-term conservation planning. The four focal species in this research are Canada Warbler, Cerulean Warbler, Golden-winged Warbler, and Wood Thrush. Selected environmental variables and multisource occurrence datasets will be used in a Biomod2 modeling framework to map current (2012-2021) and future (2050) wintering ground distributions. Current wintering ground distributions will be projected based on historical climate conditions (1970-2000 averages), while future distributions will be projected under two climate scenarios (SSP 245 and SSP 585) and three global coupled climate models. This research will provide a framework that can be used to model wintering ground distributions of other Nearctic-Neotropical migrant species.

Data acquisition and model development will take place from October 1, 2022 to mid-February 2024. Team meetings occur every five to six weeks, which included Leadership (PI, co-PIs, additional scientists) and Science (scientists and co-authors who provided technical input) groups to improve methodologies. Manuscript development began in March/April 2023 and is currently under review by co-authors. The goal is to submit this work to Ornitholigical Applications in late January 2024.

Investigator: Ryan Brodie (MS)

Advisors: Amber M. Roth (Advisor)
Sydne Record
Erin Simons-Legaard

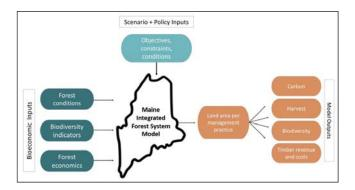
Duration: September 2022—June 2024

Cooperators:

Appalachian Mountain Joint Venture Environment and Climate Change Canada Golden-winged Warbler Working Group Partners in Flight Eastern Working Group SELVA

U.S. Fish and Wildlife Service
University of Maine – Department of Wildlife,
Fisheries, and Conservation Biology
University of Maine – Maine Agricultural and Forest
Experiment Station
Upper Mississippi/Great Lakes Joint Venture





Assessing the impact of future forest management pathways on wildlife habitat conditions and species occupancy in Maine

- Establish a baseline relationship model between forest structure and composition and species habitat use.
- Investigate how species habitat suitability changes under the resulting forest conditions of silvicultural systems.
- 3. Use an integrated modeling framework to quantify tradeoffs of future forest management pathways.

The future of Maine's forests and the ecosystem services they provide, such as wildlife habitat, carbon sequestration and storage, and timber, is uncertain in the face of many climatic, social, economic, and political influencing factors. Changes in Maine's forest management objectives are expected in the upcoming decades and can alter the forested landscape, impacting the quality and suitability of wildlife habitat. This project aims to examine Maine's socio-economic and political drivers of forest management decisions in the context of changing climates to understand how they may impact the bottom line for wildlife, carbon, and timber. The project plan is to extend recent modeling frameworks and forest sector analyses from focuses on timber production and carbon sequestration to explicitly consider the habitat implications of potential forest industry changes for big game species (e.g., moose, white-tailed deer, and black bear), another important component of Maine's forest economy. Integrated model outputs, including spatial land cover and habitat condition projections, will allow us to quantify the trade-offs of potential management pathways on our key ecosystem services over time, contributing to a more informed discussion on how to manage Maine's forests to optimize or balance their multiple functions.

The project is currently in the middle of phase one analysis - modelling the spatiotemporal effects of nine different management practices on eleven habitat indicators spanning 100 years and under three different climate scenarios (none/moderate/high). Outputs from phase one analysis will serve as bioeconomic inputs for phase two analysis kicking off in August 2024 - optimization modelling to determine an optimal distribution of management practices that will enable meeting multiple ecosystem service objectives and how key ecosystem services are anticipated to change over time under the modeled pathway.

Investigator: Christy Carovillano (MS)

Advisors: Sabrina Morano (Co-Advisor)

Adam J. Daigneault (Co-Advisor) Erin Simons-Legaard

Duration: September 2022—December 2024

Cooperators:

National Science Foundation University of Maine – Department of Wildlife, Fisheries, and Conservation Biology

University of Maine – Maine Agricultural and Forest Experiment Station

University of Maine – NRT Conservation Science University of Maine – School of Forest Resources





Landscape-scale responses of marten populations to 30 years of habitat change in commercially managed landscapes of northern Maine

- Replicate previous trapping protocols conducted during spring and summer 1989–19987 to survey spatial occurrence of resident, non-juvenile (≥1 year) martens on commercially managed timberlands bordering the western boundary of Baxter State Park. Radio-collar captured marten and track using VHF triangulation throughout the leaf-on season to estimate boundaries of sexspecific territories.
- 2. Utilize a time series of satellite imagery, aerial photography, and ground measurements to create a detailed landcover map documenting forest characteristics and harvest histories as they relate to habitat currencies for marten in Maine.
- 3. Develop landscape-scale models to evaluate how patterns of occurrence, habitat selection, density, and demographics of martens have changed in association with the cumulative effects of landscape change resulting primarily from timber harvesting.
- 4. Provide reliable models for predicting forest harvesting effects on martens in contemporary landscapes.

Since the enactment of the Maine Forest Practices Act, it is unclear to what degree forest-dependent wildlife have responded to the resulting patterns of landscape composition and connectivity. The goal of this project is to better understand the effects of cumulative landscape changes resulting from timber harvesting in the past 30 years on habitat quality for American marten in northcentral Maine. Analyses will utilize empirical data collected during historical (1989–1998) and contemporary (2018–2019) field studies of marten, which surveyed an industrial forest (T4R11/T5R11 WELS) and a forest reserve (portion of Baxter State Park). We will use these data in conjunction with a time series of forest characteristics derived from aerial photography and satellite imagery to assess potential

changes in second-order habitat selection, home range characteristics, and survival in non-juvenile, resident marten, as well as consequences for patterns of spatial occurrence, population densities, and demographics. Providing reliable models characterizing the behavioral and demographic responses of marten to varying intensities of timber harvest over time would enhance the ability of managers to both assess the current status of marten populations in contemporary landscapes and predict future outcomes of alternative forest management scenarios on marten.

Efforts during 2021 focused on conducting a multimethod analysis comparing estimates of marten detection and proportion of area occupied between camera traps and live trapping.

All data has been collected and the project is in the final stages of analysis and write up.

Investigator: Kirsten Fagan (PhD)

Advisors: Erin Simons-Legaard (Advisor)

Erik J. Blomberg Zachary G. Loman Angela K. Fuller

Duration: January 2018—December 2024

Cooperators:

Katahdin Forest Management, LLC
Pelletier Brothers, Inc.
University of Maine – Maine Agricultural and Forest
Experiment Station
University of Maine – Maine Cooperative Forestry
Research Unit





Estimating Golden-winged Warbler annual survival for integration with range -wide demographic modeling

- 1. Estimate male-focused Golden-winged Warbler annual survival across their full breeding range through temporal encounter history datasets.
- 2. Use new telemetry technology to estimate female Golden-winged Warbler annual survival in relation to male survival.

The Golden-winged Warbler (Vermivora chrysoptera) is a declining long-distance migratory bird being reviewed for protection under the Endangered Species Act. Primary drivers behind its population decline is not entirely clear. A current gap in demographic information is an understanding of adult annual survival, particularly for the more elusive adult females. Historically, females have been more difficult to recapture in mist nets and to visually resight in the field. Due to this, most encounter history datasets are largely male-focused. Our research is focused on estimating male and female annual survival across the full breeding range. To estimate male annual survival, we will collect and analyze historic encounter history datasets from range-wide Golden-winged Warbler collaborators. To better understand female survival, we will deploy coded VHF-radio NanoTags on adult males and females throughout their breeding range. Tagged individuals will be tracked through telemetry efforts in subsequent years. Comparisons of estimated annual survival for the male-focused historical records and for the NanoTagged birds will be performed to determine variations by age, sex, and geographic location.

To estimate male-focused historic annual survival, we collected 23 unique encounter histories from collaborators throughout the Golden-winged warbler range. We built a rangewide, multi-population apparent annual survival model to identify spatial and demographic variations in annual survival and assess

potential drivers of population decline. We did not find any significant spatial effect on annual survival, although the Appalachian population tended to have higher annual survival than the Great Lakes population. To better estimate female annual survival, we obtained more sex-balanced encounter histories at 12 sites throughout the breeding range from 2021-2023. We just finished our final season of data collection and updated encounter histories will be included in an apparent annual survival analysis that assesses spatial and demographic variations in apparent annual survival and return rates. Emily will defend her thesis in March of 2024.

Investigator: Emily Filiberti (MS)

Advisors: Amber M. Roth (Advisor)

Joseph D. Zydlewski

Erik J. Blomberg

Duration: October 2020—May 2024

Cooperators:

Audubon North Carolina Golden-winged Warbler Working Group Indiana University of Pennsylvania Kentucky Department of Fish and Wildlife Resources Knobloch Family Foundation Missouri Department of Conservation North Carolina Wildlife Resources Commission Road to Recovery U.S. Army, Fort Drum U.S. Fish and Wildlife Service University of Maine - Department of Wildlife, Fisheries, and Conservation Biology University of Maine - Maine Agricultural and Forest **Experiment Station** University of Minnesota-Duluth Natural Resources Research Institute University of Tennessee





Drivers of spatio-temporal dynamics in long-term studies of mammal and bird populations in Maine

- 1. To understand the long-term capacity of animals to track and exploit the wave of pulsed resources
- 2. To examine the causes and consequences of temporal increase in abundance and body weight of white-footed mouse (*Peromyscus leucopus*)
- 3. To investigate how two species of mouse (*Peromyscus* spp.) differ in their foraging behavior and its implications for tree species distributions under climate change
- 4. To identify how Canada lynx occupancy is influenced by forest composition and disturbance over space and time
- To assess the functional diversity of mammal and bird communities and how they relate to different forest management practices

Understanding the long-term population dynamics of animal populations and their resource use is fundamental to advance our knowledge of the role of populations in ecosystems. This is particularly important in a changing world, where land use and climate change are predicted to dramatically affect species distributions and interactions, ultimately modifying the structure and functioning of whole ecosystems. Therefore, we must explore the processes that create and maintain the patterns we observe in nature to better anticipate how species will behave under global change scenarios and to implement efficient conservation actions. In this context, my dissertation aims to investigate the drivers of the spatio -temporal patterns of species distributions to guide managers on how to efficiently conserve species and their services. I work with three diverse animal groups, large carnivores, small mammals, and birds. Additionally, I also work with long-term (up to 40 years of data collection) and large-scale (across the state of Maine) datasets to have a more comprehensive perspective on how wildlife responds to land management and food resources. This dissertation will

elucidate the mechanisms behind the spatial-temporal dynamics of multiple animal species, thereby providing solid foundations for the management of populations, communities, and ecosystems.

Between 2022 and 2023 I finished my third chapter where I conducted a lab experiment to compare the foraging behavior of two species of mice. This experiment took place in the Holt Research Forest and the University Forest where I caught 61 mice to include in the data analyses. This chapter is under review in Journal of Mammalogy.

My fourth chapter is in progress. This chapter is about the functional diversity of birds and mammals in managed forests. I finished the statistical analysis on 85 bird species distributed in 115 sites and 14 mammal species across 197 sites in Maine. I am currently in the writing phase and plan to submit the manuscript for publication in Animal Conservation in the spring 2024.

My fifth chapter is at the initial stage. I am currently organizing the small mammal and seed data from the Holt Research Forest.

Investigator: Gabriela Franzoi Dri (PhD)

Advisors: Alessio Mortelliti (Co-Advisor)

Malcolm L. Hunter, Jr. (Co-Advisor)

Aaron R. Weiskittel

Brian J. McGill

Cynthia S. Loftin

Duration: January 2020—December 2023

Cooperators:

Maine Department of Inland Fisheries and Wildlife





Environmental DNA (eDNA) sampling in vernal pools


- 1. Develop vernal pool eDNA assays for detecting target wildlife species.
- 2. Develop and test field protocols for vernal pool eDNA sampling.
- Cooperate with participating landowners, community science programs, and school groups to perform vernal pool eDNA sampling across Maine.

Vernal pools support habitat for numerous sensitive species that can be difficult to detect with traditional methods. Modern techniques for analyzing environmental DNA (eDNA) offers the potential to detect such species by simply collecting a small amount of water from the pools. As a relatively new field, there is little guidance on how to apply eDNA approaches to vernal pools. This project aims to develop laboratory assays and optimize field protocols for eDNA sampling of vernal pools, looking at both selected rare species as well as broader analyses of the ecological communities. In the first year, we are analyzing repeated sampling conducted at a handful of vernal pools to understand how eDNA varies over space within a pool and over time throughout the vernal pool active season. With these samples, we are developing laboratory protocols for extracting and cleaning DNA, developing PCR primers for bluespotted salamander, Jefferson salamanders and unisexual salamander complex, and conducting metabarcoding of the species in these samples. In future years we will expand our suite of target species and collect from more sites, working with landowners, community members and researchers to advance management and conservation objectives.

As of August 2024, we have performed several studies and worked in the lab to optimize eDNA protocols in vernal pools and better understand cryptic biodiversity patterns in Maine's forested wetlands. In 2021, we performed a pilot study in 12 wetlands in the

northeastern US and used eDNA metabarcoding to evaluate spatial and temporal variation in vernal pool communities. In 2023, we conducted a validation study in 15 wetlands comparing eDNA to traditional monitoring methods for amphibians and other wildlife using vernal pools. This validation study was part of a larger eDNA study in central Maine that surveyed over 30 sites to estimate blue-spotted salamander and unisexual Ambystoma breeding habitat requirements. In the lab, we have designed and tested eDNA assays for species-level and community-level ecological applications and are currently working to optimize methods for studying rare salamanders in the northeast.







Investigators:

Harrison Goldspiel (PhD)

Advisors:

Noah D. Charney (Advisor) Erin K. Grey Aram J.K. Calhoun Brian J. McGill Joseph D. Zydlewski

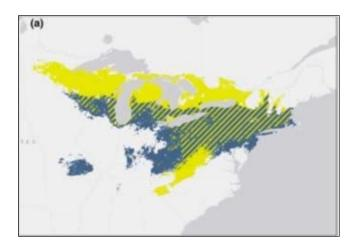
Duration:

February 2021—December 2025

Cooperators:

Cornell University - Cornell Wildlife Health Lab Massachusetts Division of Fisheries and Wildlife – Natural Heritage and Endangered Species Program

Saint Lawrence University - Department of Biology



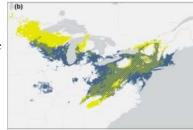
Change in climatically suitable breeding distributions reduces hybridization potential between Vermivora warbler

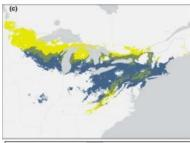
1. Use Golden-winged Warbler (Vermivora chrysoptera) and Blue-winged Warbler (Vermivora cyanoptera) historical occurrence data to predict breeding range shifts and range overlap (i.e., areas of high hybridization potential) between the two species due to climate change

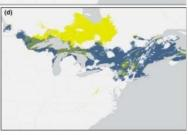
Climate change is affecting the distribution of species and their interactions, such as hybridization potential. The declining Golden-winged Warbler (GWWA) competes and hybridizes with the Blue-winged Warbler (BWWA), which may threaten the persistence of GWWA due to genetic introgression. We examined how climate change is likely to alter the breeding distributions and potential for hybridization between GWWA and BWWA. We used GWWA and BWWA occurrence data from eBird and other sources to model climatically suitable conditions under historical and future climate scenarios. Models were parameterized with 13 bioclimatic variables and 3 topographic variables. Using ensemble modeling, we estimated historical and modern distributions, as well as a projected distribution under six future climate scenarios. We quantified breeding distribution area, the position of and amount of overlap between GWWA and BWWA distributions under each climate scenario. We summarized the top explanatory variables in our model to predict environmental parameters of the distributions under future climate scenarios relative to historical climate. GWWA and BWWA distributions are projected to substantially change under future climate scenarios. GWWA are projected to undergo the greatest change; the area of climatically suitable breeding season conditions is expected to shift north to northwest; and range contraction is predicted in five out of six future climate scenarios. Climatically suitable conditions for BWWA decreased in four of the six future climate scenarios, while the distribution is projected to shift east. A reduction in overlapping

distributions for GWWA and BWWA is projected under all six future climate scenarios. Climate change is expected to substantially alter the area of climatically suitable conditions for GWWA and BWWA, with the southern portion of the current breeding ranges likely to become climatically unsuitable. However, interactions between BWWA and GWWA are

expected to decline with the decrease in overlapping habitat, which may reduce the risk of genetic introgression.







Predicted climate suitability for (a) historical (1932–1997), (b) recent past (1998–2011), (c) modern distributions (2012–2021), and future (2041-2060; for HadGEM2-AO RCP 8.5) of Golden-winged Warbler (yellow) and Blue-winged Warbler (blue) with overlapping distributions shown as a diagonal pattern. Reproduced from DOI: 10.1111/ddi.1365

Investigators:

Jessica Hightower (Postdoc) Amber M. Roth Dolly L. Crawford Wayne E. Thogmartin

Duration: December 2020—November 2022

Cooperators:

University of Maine – Maine Agricultural and Forest Experiment Station

University of Maine – Department of Wildlife, Fisheries, and Conservation Biology

U.S. Fish and Wildlife Service

U.S. Geological Survey – Maine Cooperative Fish and Wildlife Research Unit

U.S. Geological Survey – Upper Midwest Environmental Sciences Center



Effects of personality on cache pilferage and activity patterns in Maine's forest-dwelling small mammals

- Determine how intraspecific traits in small mammals, including personality and body condition, affect the ability of individuals to pilfer other individuals' seed caches.
- 2. Determine how forest management impacts personality distributions of the American red squirrel (*Tamiasciurus hudsonicus*) and how personality traits affect activity in the wild, with ecological implications for seed fate.

Personality, or the tendency for individuals to behave consistently, has been observed throughout the animal kingdom and is known to have key ecological and evolutionary consequences. Because different personalities play distinct roles in a community, it is critical to understand which personalities are more likely to complete vital ecosystem functions, and how anthropogenic land-use change may influence personality compositions of a population. The purpose of my research is to contribute to filling these knowledge gaps, using forest-dwelling small mammals as a model system. Small mammals such as mice and voles play a fundamental role in the ecosystem service of seed dispersal by caching seeds in small hoards that germinate under beneficial conditions, facilitating forest regeneration. Personality has been found to influence decision-making during foraging, resulting in different seed dispersal outcomes. Within the context of an 8-year capture-mark-recapture study, we trapped and tested the personality of small mammals using standardized behavioral tests in the Penobscot Experimental Forest in Maine.

By September 30 2023, the fieldwork, video analysis, data analysis, and paper writing was completed for the first objective on cache pilferage and in the process for the second objective on red squirrel activity patterns.

https://alessiomortelliti.weebly.com/

Investigators: Brigit Humphreys (MS)

Advisors: Alessio Mortelliti (Advisor)

Sydne Record Danielle L. Levesque

Duration: January 2022—July 2024

Cooperators:

University of Maine
University of Maine – Department of Wildlife,
Fisheries, and Conservation Biology





Developing an optimal monitoring program for the Endangered Togean Islands babirusa through the support of citizen scientists

- 1. Identify key habitat features and map the distribution of the Togean babirusa.
- 2. Develop a cost effective monitoring protocol for the species.
- 3. Train national park wardens and local citizen scientists to conduct the monitoring.

Conserving large mammals on small islands poses a great challenge, given their high resource demand within the limited space available. The endangered Togean Islands babirusa (*Babyrousa togeanensis*) is one of these species, with a distribution range limited to four small islands in the Togean Archipelago, Indonesia. Despite being listed as endangered, very little information is available on the distribution and ecology of this species. To address this critical knowledge gap, we here report the first field-based ecological study of the Togean Islands babirusa across its entire distribution range.

Following a stratified random sampling procedure, we distributed camera traps at 103 stations across four islands to collect data on the species distribution from July-October 2022. We performed an occupancy modeling analysis to assess the species' habitat use, with various habitat features estimated through remote sensing and field measurements as covariates. We found that forest and mangrove availability over a large area positively influenced babirusa habitat selection. Babirusas only made use of agricultural areas when large forest areas were available nearby. Our results highlight the benefits of redesigning the national park area to accommodate babirusa habitat requirements by trading non-protected and protected areas, specifically removing some non-forested areas from park status (about 30% of the park area) and adding to the park some forests that are currently unprotected (about

50% of total forested area). Our case study exemplifies key challenges associated with conserving large mammals on small islands and highlights the importance of following an adaptive management approach, which in this case implies shifting 30% of the current protected area.

https://www.iucn-wpsg.org/post/developing-anoptimal-monitoring-program-for-the-endangeredtogean-islands-babirusa-through-the-supp



Investigators: Agus Sudibyo Jati (PhD)
Bayu Wisnu Broto

Advisors:

Alessio Mortelliti (Advisor) Noah D. Charney Malcolm L. Hunter, Jr Shawn R. Fraver Daniel J. Hayes

Duration: February 2021—December 2025

Cooperators:

Kepulauan Togean National Park Agency, Indonesia IUCN Save Our Species

Alliance for Tompotika Conservation, Indonesia The Mohamed bin Zayed Species Conservation Fund Zoological Society for the Conservation of Species and Populations

Rufford Foundation



Engaging stakeholders in community driven wetland conservation

- Investigate program sustainability of the Maine Vernal Pool Special Area Management Plan (VPSAMP) through qualitative program evaluation in the first wave of towns that have recently adopted the VPSAMP (Topsham, Orono); add additional towns to the database of social and institutional factors as research and SAMP progresses. Additionally, test whether existing sustainability frameworks for health research apply to the VPSAMP.
- 2. Use the database and data collected from observations and stakeholder interviews to to examine what characteristics (including governance structures, and community capacities (i.e., technical assistance, administrative staffing, funding, structure of town governance, social networks and level of support of relevant town boards and committees) may influence acceptance and implementation of the Maine Vernal Pool SAMP in different community contexts.
- 3. Develop a spatial analysis tool for land trusts and municipalities to aid with Vernal Pool SAMP implementation.

This project will provide an analysis of social and institutional factors that impact the use of the VPSAMP for vernal pool conservation. The primary goal of this research is to examine factors that influence adoption and implementation of the VPSAMP for vernal pool conservation in diverse community contexts around Maine, and to identify tools and strategies that enhance community capacities and reduce roadblocks. The project will use a combination of qualitative and quantitative research methods for a mixed-methods approach to provide a broad understanding of the social factors and spatial factors influencing VP SAMP program sustainabiltiy. Document analysis and interviews will be used for qualitative analysis and spatial analysis tools will be used for quantitative analysis. The research team will seek to publish academic manuscripts and a masters

thesis from this research as well as provide the VPSAMP community with a program evaluation report of our findings.

The project is in the analysis and writing stage. Megan Leach has conducted interviews with SAMP participants, collected field notes and created a GIS model for land trusts that prioritizes land parcels for conservation easements. She is currently analyzing interviews and running the model analysis for towns that have vernal pool data layers. She plans to defend her thesis over the summer.

Investigator: Megan Leach (MS)

Advisors: Aram J.K. Calhoun (Co-Advisor)

Jessica J. Jansujwicz (Co-Advisor)

Duration: September 2021—August 2024

Cooperators:

Brunswick Topsham Land Trust Orono Land Trust Orono, Town of Topsham, Town of





Birds, Trees, and Satellites: Modeling high-elevation spruce-fir forest patch dynamics to inform forestry practices and Bicknell's Thrush breeding habitat models

- Model spatial characteristics of Bicknell's Thrush breeding habitat in the Northeast US and Southeast Canada.
- Translate findings into silvicultural recommendations that aid managers of working forests.

This research focuses on Bicknell's Thrush and their breeding habitat selection in the Northeast US and Southeast Canada. Bicknell's Thrush is a declining migratory songbird that breeds in both naturally disturbed high-elevation spruce-fir forests and working forests regenerating after harvest. These forests are typically at lower elevations and resemble their natural breeding habitat, although the effects on breeding behavior are largely unknown.

The primary objective of my research is to model the spatial characteristics of Bicknell's Thrush breeding habitat using field data and remote sensing technologies. Analyses will rely on citizen science data to estimate Bicknell's Thrush spatial abundance and satellite and LiDAR datasets to map forest composition and structure. By analyzing patterns and trends in habitat selection, I aim to identify factors affecting the availability and quality of breeding sites.

The ultimate goal of this research is to translate these findings into practical silvicultural recommendations that aid forest managers. By providing insights into how disturbances impact habitat suitability, my work will help develop management practices that support the long-term viability of Bicknell's Thrush populations. This research will serve as a framework for predicting habitat suitability for Bicknell's Thrush and similar species, contributing to effective conservation planning and management.

We have created maps for the majority of the Bicknell's Thrush breeding range which quantify land cover composition and 3D structure. Spatial characteristics, namely the size, shape, and arrangement of forest patches, were combined with point count surveys to model habitat selection. Our models tend to predict higher abundances of Bicknell's Thrush when there are large patches of dense, short spruce-fir forest that are minimally fragmented. Proximity to tall, sparse forests can negate this preference, possibly due to increased nest predation from squirrels and competition with other bird species. Our parsimonious multivariate model is in agreement with previous findings; the most efficient way to model Bicknell's Thrush breeding habitat is by considering elevation and vegetation density.

https://ambermroth.weebly.com/

Investigator: James Longo (MS)

Advisors: Amber M. Roth (Advisor)
Erin Simons-Legaard
Nicole S. Rogers

Junior A. Tremblay

Duration: January 2023—March 2025

Cooperators:

Environment and Climate Change Canada University of Maine – Maine Agricultural and Forest Experiment Station





Evaluating Management Methods to Conserve a Nesting Tern Colony on Petit Manan Island, ME

1. Explore the effect of vegetation management actions, such as mowing and burning of vegetation, as well as lethal management, such as egg control, on reducing laughing gull nest density and increasing the tern population on the island

Many islands in the Gulf of Maine provide nesting refugia for a variety of breeding seabird populations. Many colonial seabirds are in decline due to threats such as food depletion from overfishing, competition for nesting space, habitat loss, and adverse weather conditions due to climate change. Increasing native predator populations, particularly gulls, pose a significant threat to smaller seabird species and conservation efforts. Our goal was to evaluate control measures to reduce the impact of laughing gulls on Common and Arctic tern populations on Petit Manan Island as part of a conservation program implemented by the U.S. Fish and Wildlife Service. Vegetative management, including mowing and burning, and lethal methods, such as egg destruction, were studied to assess their efficacy in reducing gull nesting and restoring tern colonies. Years with more mowed area corresponded to increased gull and tern nest counts, though this was confounded by a large tern emigration event in the same years. Nevertheless, mowing is likely important for creating and maintaining tern nesting habitat. Egg control had a potential positive but inconclusive impact on gull nest counts, warranting further investigation. Management efforts should continue to maintain nesting habitat for tern populations and should be considered to mitigate the impacts of gull predation across seabird islands in the GoM and beyond.

Investigator: Carolina Alexa Luciani (MWC)

Advisors: Amber M. Roth (Advisor)

Cynthia S. Loftin Linda J. Welch

Duration: August 2022—May 2024

Cooperators:

U.S. Fish and Wildlife Service





Resource selection in a landscape of fear: effects of risk perception and personality on small mammal microhabitat use and seed choice

- 1. Assess how predator presence alters associations between small mammal microhabitat selection and personality.
- 2. Determine the consequences of gray squirrel personality on novel seed dispersal .
- 3. Assess how predation risk and personality influence seed foraging decisions by southern red-backed voles.
- 4. Investigate how the personality of small mammals influences their effectiveness at finding seeds.
- 5. Determine how the proportion of personalities in a small mammal population affects forest regeneration.

I am working on an ongoing capture-mark-recapture small mammal study in the Penobscot Experimental Forest and will use capture and personality data from all 8 years of this study. I will conduct predator monitoring, use microhabitat data from our study area, and map home ranges of individuals to link personality to microhabitat selection under variable predation risk. I will trap squirrels throughout New England, run personality tests, and offer seeds, including seeds native throughout New England and seeds native only in southern New England, to assess how squirrel personality affects dispersal variables and whether these relationships are mediated by seed novelty. For objective #3, I will use data collected about the decisions of voles at risky versus safe foraging sites to determine the role of personality and predation risk in foraging decisions. I will also conduct a field experiment offering scattered seeds to small mammals and recording how long they search for seeds, the area they search over, and how many seeds they find to determine individual effectiveness. Lastly, I will incorporate our data with forest growth simulators to determine how changing proportions of personalities

in a population influence the number of seeds that are recruited in the next generation.

This year was the eighth and final field season for the small mammal capture-mark-recapture study, so I have personality and demographic data for eight years available to me and have completed all field work for all of my objectives, including conducting a foraging experiment for objective #4 this past year. I have completed objective #3 and published a paper detailing the results of this analysis. I have also completed objective #2 and have submitted a final version for review as well as revisions on this manuscript and am awaiting a final decision about publication of this manuscript. I am in the process of analyzing and writing objective #2 now. The next steps are to submit my manuscript for objective #2 and analyze the data for objectives #4 and #5 and prepare manuscripts.

Investigator: Margaret Merz (MS)

Advisors: Alessio Mortelliti (Co-Advisor) Sydne Record (Co-Advisor) Sabrina Morano

Aaron R. Weiskittel Brian J. McGill

Duration: July 2021—May 2025

Cooperators:





BCG Model Upper Tana Watershed

- 1. Conduct a comprehensive literature review on biotic indices to ascertain the potential use of community science collected bird data in bioassessmenta and use of birds as bioindicators to assess watershed health.
- Evaluate the impacts of disturbance/stressors on the bird community composition in the Upper Tana Watershed, identifying key bird species that serve as reliable indicators for different levels of watershed disturbance.
- Combined with results of objective 1,2, available literature, and Kenyan Ornithologists, develop a bird-based biotic index for riparian watersheds using assemblages derived from community science observations for the UTW.

Watersheds are complex hydrological systems supporting biodiversity. Measuring ecosystem integrity at a watershed scale may be important to understanding and prioritizing conservation. Most watershed integrity indices have relied on aquatic macroinvertebrates, fish, and algae. Despite relatively wide adoption, indices developed from these taxonomic groups may be expensive and time consuming. The popularity of birding and the recent increases in community science projects associated with birds suggest that they may provide a promising alternative. However, it remains relatively unknown to what extent community science generated data on birds can be used to inform watershed bioassessments. I seek to develop an avian biotic index to assess the status of the Upper Tana Watershed in Kenya as a case study using community science bird data from the Kenya Bird Map project and the habitat characteristics generated from spatial and temporal land cover analysis to examine relationships between landscape composition features and avian diversity. The pilot working draft bird-based Biological Condition Gradient (BCG) matrix includes 6 tiers based primarily on forest bird species. I seek to further explore the variables and tiers that best describe bird community relationships with ecosystem condition and hope that this can be used as a model elsewhere to help inform best watershed management practices.

Programme start, compile data					
sets;Avian, Land	May	May	May	May	Dec
Usel	22	23	24	25	25
Proposal	x	x	X		
Development	Λ	Λ	21		
Chapter 1	X	X		X	
Completion					
Chapter 2		X		X	
Completion					
Chapter 3		X		X	
Completion					
Chapter 4	v	X			X
Completion		Λ			
Final report					
(dissertation,					X
graduation)					
Final					X
Recommendation					Λ

Student presented his proposal on the 17th of April 2023, and began working on his first chapter reviewing literature on biotic indices and biotic methodologies, applications, and potential for use at a watershed scale. Similarly, the student began working on his datasets specifically cleaning up the data and preparing it for further analyses. He also had his first committee meeting in the current reporting period.

The literature review is now 40% complete, focusing on recent studies of bioindicators in freshwater ecosystems, and the potential of using community science bird data in developing biotic indices. Data cleanup is progressing well, with 60% of the Kenya BirdMap data standardized and outliers identified. The committee meeting provided valuable feedback on methodology, suggesting incorporating additional environmental variables. Next steps include completing the literature review, finalizing data preparation, and beginning preliminary spatial analyses of bird distribution patterns. The student has identified challenges in integrating diverse data sources and is developing a robust data management plan. Overall, the project is on track with minor adjustments to the analytical approach based on committee recommendations.

Investigator: Edwin Njuguna (PhD)

Advisors: Christina A. Murphy (Co-Advisor)

Cynthia S. Loftin (Co-Advisor) Malcolm L. Hunter, Jr. (Co-Advisor) David Courtemanch

Brian J. McGill

Duration: May 2022—December 2025

Cooperators:

The Nature Conservancy



Habitat selection and early-life survival in hybridizing Vermivora warblers at Fort Drum, NY

- 1. Model Fort Drum's available forest bird habitats.
- 2. Investigate influences of parental phenotype and genotype on Vermivora nest and fledgling habitat selection and survival.
- 3:. Examine how the synergistic effects of phenotype, migratory timing, and nesting habitat availability influences nest success and fecundity.

Interbreeding between Golden-winged Warbler (Vermivora chrysoptera) and Blue-winged Warbler (V. cyanoptera) is one of the most well-studied examples of hybridization in new-world passerines. This research aims to address key unresolved questions in this declining genus of songbirds by focusing on the critical life stages when hybridization and extreme genetic bottlenecking occur: the early-life nesting and postfledging stages. By monitoring nests, radio-tracking fledglings, and sampling micro-site vegetation characteristics using modern remote sensing and modeling techniques, I hope to elucidate long-standing unknowns in this hybrid system. Primarily, I hope to understand what drives the apparent replacement of Golden-winged Warbler by Blue-winged Warbler in ephemeral young forest ecosystems.

Fort Drum Military Installation in Jefferson County, New York is the premier site for studying Vermivora hybridization due to its extensive regenerating forests which support a high abundance of admixed breeding phenotypes. Studying the hybridizing Vermivora populations at Fort Drum during early life stages offers a detailed case study on how migration timing and nest -site availability may affect juvenile survival in hybrids systems. This research may reveal how early-life survival can influence phenotypic shifts over time, and provide novel insights into how anthropogenic impacts on habitat and climate may inadvertently reverse speciation in two closely related songbirds.

From May 1 to July 31, 2023, and 2024, our field crew gathered data at Fort Drum. We documented approximately 636 male territories of diverse phenotypes and located 97 active nests (≥1 egg laid), monitoring them every three days until failure, fledging or abandonment. We tagged 80 fledglings, tracking them daily for 1,073 encounters until mortality, tag failure, or parental independence. We banded 313 adults to record plumage traits and collect blood samples for genotyping, and banded and bled 151 juveniles to assess parentage. Additionally, we collected 284 fecal samples for diet analyses in collaboration with Northern Arizona University and Pennsylvania State University. Vegetation was sampled at all active nests and at paired available plots, and at 312 random stratified plots across all vegetated habitats. All locations were documented using a sub-foot GNSS receiver to link micro-site vegetation to aerial LiDAR and multispectral data. Formal analyses and writing are currently in progress.

Investigator: Kurt M. Ongman (MS)

Advisors: Amber M. Roth (Advisor)
Erik J. Blomberg

Brian J. Olsen David P..L. Toews

Duration: August 2022—June 2025

Cooperators:

Army Corps of Engineers
Fort Drum Natural Resources Branch
Northern New York Audubon Society
Pennsylvania State University
U.S. Fish and Wildlife Service
Garden Club of America
Northern Arizona University





Drivers of space use and winter tick loads of moose in Maine

- 1. Determine the demographic and environmental characteristics that drive variation in seasonal home and core range area in moose, pertaining to the winter tick drop-off and questing periods.
- 2. Quantify seasonal home range overlap of moose.
- 3. Explore drivers of variation in seasonal home range overlap in moose.
- 4. Evaluate effects of habitat use, seasonal overlap, and climate conditions on winter tick loads of moose.

This research aims to examine explore relationships between moose space use, seasonal overlap, climate, and winter tick loads on moose in Maine. To accomplish this, we are exploring what factors drive variation in moose seasonal home ranges. We are interested in biotic variables, such as moose age, as well as abiotic variables, such as forest composition and snow depth. We are also investigating how these factors influence seasonal home range overlap and winter tick loads on moose.

The Maine Department of Inland Fisheries and Wildlife has been deploying GPS collars on moose since 2014 as a part of a larger study on moose survival. Using this collar data, we are estimating seasonal home and core ranges of moose corresponding to the questing (fall) and drop-off (spring) periods of winter tick. Individual fall and spring home/core ranges will be calculated to quantify how home/core range area and seasonal overlap, in addition to landscape variables, influence exposure to winter ticks. We are also considering how these variables interact with climate variables to determine effects on winter tick loads. We hope that the results of this research will help inform the dynamics of the winter-tick/moose system and potentially guide management decisions.

Within this reporting period, we calculated seasonal home and core ranges (n = 330 spring, n = 297 fall) across years for individual female moose (n = 159

individuals). We estimated seasonal home range overlap for 111 individual females. We explored the effects of environmental and demographic variables on seasonal home/core range area and seasonal home range overlap. Forest age, snow depth, precipitation, and moose age all affected range area and seasonal overlap, with the strength of effects varying by season and isopleth level (home vs. core range). While higher proportions of older forest across spring and fall home ranges was associated with greater seasonal overlap, moose demonstrated strong selection for young forest within these overlapping areas compared to the surrounding landscape.

For the second part of this project, we are using the home range and seasonal overlap results to examine

relationships between habitat use and winter tick loads on moose. We generated metrics of fall site fidelity of individual moose using the fall home range data across years. We are currently exploring how the fall habitat use, seasonal overlap, and climatic conditions affects winter tick loads of moose.



Investigator: Annie Stupik (MS)

Advisors: Sabrina Morano (Co-Advisor)
Pauline L. Kamath (Co-Advisor)

Erin Simons-Legaard

Duration: September 2021—August 2024

Cooperators:

Maine Department of Inland Fisheries and Wildlife Morris Animal Foundation National Science Foundation University of Maine – Department of Wildlife, Fisheries, and Conservation Biology University of Maine – Maine Agricultural and Forest Experiment Station

University of Maine – NRT Conservation Science University of Maine – School of Food and Agriculture University of Maine – Senator George J. Mitchell Center



Ecological consequences of small mammal personality and land-use change on stress response, novel seed dispersal, vector-pathogen disease dynamics, and interspecific competition

- 1. Assess whether land-use change differentially affects behavioral types in deer mice, if effects are mediated by glucocorticoids, and if there are associated fitness consequences.
- Examine how personality-driven seed predation/ dispersal decisions affect the expansion of climatechange-induced range shifts in plant species.
 Does personality predict selection, predation, and dispersal of novel seeds?
 Do silvicultural practice modify relationships between personality and seed interaction parameters?
- 3. Explore personality traits as determinants of Lyme disease infection status, if this relationship is mediated by microhabitat use, and if land-use change can alter existing relationships.
- 4. Determine how individual survival depends on the behavioral composition of neighboring heterospecifics and whether land-use change affects these relationships.

The project plan is to explore how land-use change affects individual behavioral variation which in turn may affect dynamics on the community and ecological scale. I will be continuing a capture-mark-recapture study on 5 species of small mammals in the Penobscot Experimental Forest (Bradley, ME) alongside two other graduate students. This CMR study began in the summer of 2016, incorporates 3 different behavioral tests, and will continue until the end of the field season in 2023 for a total data set spanning 8 years. Since June 2020, I have finished collecting data and samples for objectives #1, 2, 3, and 4. Objective 3 has been published in the Journal of Mammology, the manuscript for objective 2 is currently under review, and I am working on the analysis for objective 4. I plan

to submit by this winter while concurrently working on objective one. I plan to defend May of 2025.

To date, there are 8 complete seasons of demography and personality data. I have finished analysis for my second objective and am currently in the process of working on the analysis for the fourth objective. I have been able to secure some funding for laboratory analysis related to objective 2 and am in contact with a collaborator to run a pilot trial at the University of Michigan.

Investigator: Ivy Yen (PhD)

Advisors: Alessio Mortelliti (Advisor)

Noah D. Charney Shawn R. Fraver Allison Gardner Michael T. Kinnison

Duration: June 2020—May 2025

Cooperators:

National Science Foundation – Experimental Program to Stimulate Competitive Research University of Maine – Department of Wildlife, Fisheries, and Conservation Biology University of Maine – School of Biology and Ecology





Identification, characterization, and threat assessment of groundwater dependent ecosystems (GIE) in the northeastern United States	57
Can freshwater fisheries provide sustenance in an age of scarcity, simplification and strife? A biophysical economic analysis of ice-angling for panfish in central Maine	59
A collaborative organizational network analysis of the cooperative research units program	60



Identification, characterization, and vulnerability assessment of groundwater influenced ecosystems (GIE) in the northeastern United States

- 1. Create a habitat suitability model that predicts GIE presence based on spatial data describing hydrogeologic conditions.
- 2. Determine vulnerability of GIEs across the region to environmental and anthropogenic factors.
- Use novel and traditional approaches (Landsat TIR imagery and mechanistic models) to map GIE locations across various spatial scales and analyze results.
- 4. Select a subset of sites surveyed to further characterize the hydrology, ecological setting, and to survey for groundwater-dependent biota.
- 5. Develop a user guide for deploying continuous hydrologic monitoring equipment for characterizing conditions of GIEs on conservation land.

ABSTRACT: Globally, groundwater influenced ecosystems (GIEs) are increasingly vulnerable to climate change and anthropogenic modifications. Groundwater management decisions for human use often do not consider ecological effects of those actions on GIEs, which rely on groundwater to maintain ecological function. This disparity can be attributed in part to a lack of information about where these systems are found and relationships with the surrounding landscape that may influence the environmental conditions and associated biodiversity. Knowledge of occurrence of GIEs in the northeastern United States is incomplete; as expanding urban areas alter the regional hydrology, threats to groundwater resources are expected to increase. Despite the importance of these resources to both human and wildlife populations, GIEs in the region are largely unmapped and poorly studied. The objectives of our

research were to identify and conduct a vulnerability assessment for GIEs across the northeastern United States across spatial scales relevant for management.

At the region scale, we used an ensemble correlative distribution modeling approach to predict landscape scale suitability for GIEs in two ecologically distinct ecoregions (EPA Level II ecoregions: Atlantic Highlands, Mixed Woods Plains) in the northeastern United States. Results indicated that 1% of the land area in each ecoregion had high suitability for GIE presence. Variables contributing to GIE landscape suitability varied between the ecoregions with suitability in the mountainous Atlantic Highlands ecoregion being influenced mainly by topography derived variables, whereas in the rolling hills Mixed Wood Plains ecoregion geology variables were predicted to greatly influence suitability. At the local scale, we used Landsat Thermal Infrared (TIR) imagery to detect groundwater discharge zones at the land surface with a multi-temporal approach to look at spatial and temporal trends of groundwater discharge in a large peatland complex. We identified river reaches and wetlands that had multiple years of imagery indicating relative thermal stability (potential groundwater discharge). Additionally, we were able to identify significant trends in temperatures over time with temperatures increasing in wetland types in our study area. Our results highlight approaches that can be effectively implemented to identify GIEs at the landscape and local scales that better our understanding of these systems in the northeast.

We estimated pixel (30 m x 30 m pixels) and watershed (HUC12) scale vulnerability with variables describing adaptive capacity (topographic wetness index, hydric soil, physiographic diversity), exposure (climatic niche), and sensitivity (aquatic barriers, proportion developed

Investigator: Shawn Snyder (PhD)

Advisors: Cynthia S. Loftin (Co-Advisor)

Andrew S. Reeve (Co-Advisor)

Daniel J. Hayes

Aram J.K. Calhoun


Martin A. Briggs

Duration: June 2019—August 2023

Cooperators:

U.S. Fish and Wildlife ServiceU.S. Geological Survey – Maine Cooperative Fish and Wildlife Research UnitUniversity of Maine

or agriculture). Approximately, 26% of GIEs are potentially vulnerable with 40% being vulnerable to climate exposure and 19% vulnerable to land use practices (agriculture and developed lands). Precipitation of the warmest quarter and driest month were the most important predictors of GIE climatic niche, suggesting that GIEs could be most impacted by climate effects that change or alter precipitation patterns. Results from our vulnerability analysis indicate that the persistence of GIEs in the northeast could be linked to the timing and frequency of precipitation and that effects of climate change could pose the most substantial threat to GIEs in the northeast.





Can freshwater fisheries provide sustenance in an age of scarcity, simplification and strife? A biophysical economic analysis of ice-angling for panfish in central Maine

- 1. Use otoliths from ice fished panfish to infer survival, growth, longevity, age -size structure and biomass production of focal fisheries
- 2. Investigating lake productivity of Central Maine ponds using food-web models and largescale data like transparency, conductivity, alkalinity, total phosphorus, nitrogen and chlorophyll A
- 3. Angler behavioral responses to climate and economic crises
- 4. Characterize evolutionary response of local Panfish populations across different ponds

Resource depletion, pollution, climate heating, inflation, and sociopolitical unraveling are all indicators to the present and impending economic downturn that awaits humanity as ecological footprint downsizes to fit local, regional, and planetary carrying capacity. In response to this, some Mainers will turn directly to their local environment for sustenance through fishing, hunting, foraging, and other back-to-land activities. Hence, this research will investigate the capacity of iceangling for Black Crappie and other Sunfishes to provide sustenance for Mainers during a future of scarcity, simplification, and strife. We will combine traditional fisheries science and biophysical economic analysis to assess the capacity of ice-angling to provide sustenance for Mainers. Our approach integrates traditional fisheries science with biophysical economic analysis to evaluate the capacity of ice-angling to contribute to the sustenance needs of Maine residents. Specifically, we will 1) Use otoliths from harvested Panfish spanning 10+ years to infer vital characteristics of individuals and populations: survival, growth, longevity, age and size structure, and biomass production; 2) Incorporate results from otolith analysis with food web models to investigate capacity of local Panfish populations to feed Maine anglers; 3) Use

morphometric characteristics of harvested panfish to evolutionary responses of local panfish under various harvesting scenarios; and 4) Explore how climate heating and economic shocks conspire to change angler behavior towards ice fishing.

Our initial focus has been on utilizing otoliths, the fish's inner ear structures, to infer vital population characteristics of our target fish species. By analyzing these structures, we can gain valuable insights into biomass harvest and growth trajectories. So far we have results of biomass harvest and growth trajectories and manuscripts writing is currently in progress.

Investigator: Deborah Alademehin (PhD)

Advisors: Stephen M. Coghlan, Jr., Christina A. Murphy

Cynthia S. Loftin Jessica J. Jansujwicz Michael T. Kinnison

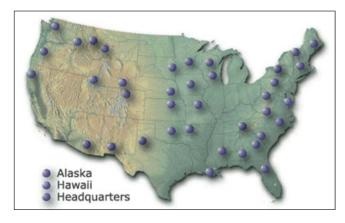
Duration: August 2022—May 2026

Cooperators:

University of Maine – Maine Agricultural and Forest Experiment Station University of Maine – Department of Wildlife,

Fisheries, and Conservation Biology





A collaborative organizational network analysis of the cooperative research units program

- Examine the variation among Unit and Cooperator characteristics as linked to success in meeting mission goals.
- 2. Determine how spatial characteristics play a role in meeting unit goals.
- 3. Characterize cooperator engagement and communication and identify barriers to effective collaboration.
- 4. Assess the success of the Units in terms of demographic inclusivity at all levels.
- 5. Describe the degree to which changes in natural resource management have influenced the CRU Program's mission goals.

The USGS Cooperative Fish and Wildlife Research Units (CRU) program originated in 1935 to fill a need for qualified wildlife and fisheries professionals and provide evidence-based research to inform resource management. Currently, the program supports 42 individual units in 40 states and formalizes relationships between a state natural resources management agency, a host university, the USGS, the USFWS, and the Wildlife Management Institute. The CRU has contributed to a legacy of success by conducting decades worth of research projects while mentoring graduate students and providing technical assistance to address the breadth of cooperator information needs. Though its contributions to research and management are well regarded, questions have been raised about the program's long-term success in meeting mission goals given the changing natural resources landscape.

The Units and Cooperating are diverse and serve a community with equally varied economic and conservation priorities. Cooperating partners employ different management styles, strategies, and resources to meet programmatic goals. These differences likely influence how individual units operate. Using surveys,

interviews, and historical accounts, we will conduct social network analyses to examine the structure, communication, and socio-technical connectivity of the program. The data we collect will allow us to characterize the current state of the CRU, identify variability across the Units, and link specific attributes to success in meeting mission goals. In particular, we will investigate how relationships among cooperators (internal and external) shape program outcomes, the effect of regional variability, and diversity across the Units and Cooperators.

In the 2022-23 fiscal year, the social network analysis of CRU Cooperators continued, refining our understanding of collaboration patterns and influencing factors. The OMB-approved Cooperator perception survey was successfully administered, capturing diverse viewpoints on program effectiveness from various leadership levels and organizations. We completed an analysis of 20 years of CRU publications, revealing trends in co-authorship, organizational representation, and evolving research topics. This bibliographic study provided valuable insights into changing priorities among cooperators. Our ongoing examination of historical website data of signatory cooperators, dating back to 1996, is tracking shifts in organizational culture, priorities, and public communication strategies. This multi-faceted approach is enhancing our understanding of the CRU program's evolution, its impact, and how cooperators have adapted to address emerging conservation challenges over time.

Investigator: Sarah Vogel (PhD)

Advisors: Cynthia S. Loftin (Co-Advisor)
Joseph D. Zydlewski (Co-Advisor)

James M. Cook
David C. Fulton
Linda Silka

Duration: September 2020—May 2025

Cooperators:

University of Maine – Department of Wildlife,
Fisheries, and Conservation Biology
U.S. Geological Survey – Maine Cooperative Fish and
Wildlife Research Unit





PUBLICATIONS

- Blomberg, E, A Fish, L Berigan, A Roth, R Rau, S Clements, G Balkcom, B Carpenter, G Costanzo, J Duguay, C Graham, B Harvey, M Hook, D Howell, S Maddox, S McWilliams, S Meyer, T Nichols, C Roy, B Pollard, C Slezak, J Stiller, M Tetreault, L Williams. 2023. The American woodcock Singing Ground Survey largely conforms to the phenology of male woodcock migration. *Journal of Wildlife Management* 87: e22488. https://doi.org/10.1002/jwmg.22488
- Buckardt Thomas, A, AM Roth, DJ McNeil, KE Johnson, and JL Larkin. 2023. Evaluating golden-winged warbler use of alder and aspen communities managed with shearing in the western Great Lakes. *Ecosphere* 14. https://doi.org/10.1002/ecs2.4443
- Dri, G. F., E.J. Blomberg, A. Mortelliti. 2023. Optimal monitoring protocols for Canada lynx (*Lynx canadensis*) in Maine using a 25-year dataset. Final report to Maine Department of Inland Fisheries and Wildlife. University of Maine, Orono, ME 04469.
- Dri, G.F., C.S. Fontana, C.S. Dambros. 2023. Suburban forest patches have high functional and phylogenetic diversity in bird communities. *Urban Ecosystems* 27:349-358.
- Evans, B., A.M. Brehm, G.F. Dri, A. Bolinjkar, G. Archambault, A. Mortelliti. 2023. Differential habitat use between demographic states of

- black bears in managed timber forests. *Journal of Wildlife Management* e22501.
- Figueroa-Muñoz, G., Olivos, J.A., Arismendi, I., Fabiano, G., Laporta, M., Silveira, S., González-Bergonzoni, I., Pavez, G., Ernst, B., Ciancio, J.E., Harrod, C., Di Prinzio, C.Y., Chalde, T., Murphy, C.A., and Gomez-Uchida, D. 2023. Contemporary distribution of non-native Chinook salmon (*Oncorhynchus tshanytscha*) in South America. *Biological Invasions*. https://doi.org/10.1007/s10530-023-03083-7
- Flye, M., C. Sponarski, J. Zydlewski, and B. McGreavy. 2023. Leading the charge: A qualitative case-study of leadership conditions in collaborative environmental governance structures. *Journal of Environmental Management*, 348, 119203-119203.
- Gerth, W.J., Murphy, C.A., and Arismendi, I. 2023. Caddisfly dives for oviposition: Recordshattering depths and poor life choices in a dammed river system. *Freshwater Science*. https://doi.org/10.1086/724053
- Hightower, JN, L Crawford, WE Thogmartin, KR Aldinger, S Barker Swarthout, DA Buehler, J Confer, C Friis, JL Larkin, JD Lowe, M Piorkowski, RW Rohrbaugh, KV Rosenberg, AM Roth, C Smalling, P Bohall Wood, R Vallender, and AM Roth. 2022. Spatiotemporal variation in the distribution of Golden-winged Warbler (*Vermivora chrysoptera*) and Blue-winged Warbler (*V. cyanoptera*) as a function of climate; implications for management and conservation. *Diversity and*

- *Distributions* 29. https://doi.org/10.1111/ddi.13659
- Molina-Moctezuma, A., Stich, D., and Zydlewski, J. (2022) Effects of dam-induced delays on survival of Atlantic salmon juveniles in the Penobscot River. Canadian Journal of Fisheries and Aquatic Sciences. DOI: TBD. IP -129261, BAO approval date August 31, 2022. [C:60, D:10, I:20, W:10].
- Murphy, C.A., Pollock, A.M.M., Strecker, A., Johnson, S.L. 2022. Minimal diel vertical migration and consistent zooplankton capturability in low productivity reservoirs, Oregon. *Journal of Plankton Research* https://doi.org/10.1093/plankt/fbac060
- Peterson, E., Thors, R., Frechette, D., Zydlewski, J. (2023) Efficiency of adult sea lamprey approach and passage at the Milford Dam fishway, Penobscot River, Maine, United States. North American Journal of Fisheries Management. 43:1052–1065. DOI: 10.1002/nafm.10919
- Pohlman, CK, AM Roth, MJ Hartley, ML Hunter, BJ McGill, and RS Seymour. 2023. Experimental natural disturbance-based silviculture systems maintain mature forest bird assemblage long-term in Maine (USA). Forest Ecology and Management 528. https://doi.org/10.1016/j.foreco.2022.120630
- Ramberg-Pihl, N., Klemmer, A., Zydlewski, J., Coghlan, Jr., S., and Greig, H. (2023)
 Unravelling the impacts of competition and warming on juvenile Atlantic salmon (*Salmo salar*) performance in Maine streams. *Ecology of Freshwater Fish.* 32:606–617. DOI: 10.1111/eff.12711
- Rubenstein, S., Peterson, E., Christman, P., and Zydlewski, J. (2022) energetic consequences to migrating Atlantic salmon (*Salmo salar*) delayed below dams. *Canadian Journal of Fisheries and Aquatic Sciences*. DOI: TBD. IP-137191, BAO approval date August 15, 2021. [C:100, D:10, I:30, W:10].
- Snyder, S.D., Loftin, C.S., and Reeve, A.S. 2023. Predicting the presence of Groundwater Influenced Ecosystems in the northeastern

- United States with ensemble correlative distribution models. (*Water*, 2023)
- Snyder, S.D., Loftin, C.S., and Reeve, A.S., 2023. Distribution Models Predicting Groundwater Influenced *Ecosystems in the Northeastern United States: U.S. Geological Survey data release*, https://doi.org/10.5066/P97DJ8E6.
- Ulloa-Yañez, A., G. Figueroa-Muñoz, D. Nuñez, L. Boyero, P. De los Rios, J. Martin, X. Jaque, C. Esse, F. Correa-Araneda. 2023. Preliminary records of abundance and morphometry of the Tiger crab Aegla concepsionensis (Schmitt, 1942) (*Anomura, Aeglidae*) in a lake of Southern Chile. *Crustaceana* 96(8): 751-765.
- Vogel, S. and Jansujwicz, J., 2022. Navigating fish passage decisions during regulatory dam relicensing in Maine. Fisheries Management and Ecology, 29(1), pp.69-87.
- Whittum, K., Zydlewski, J., Coghlan, Jr., S.,
 Hayes, D., Watson, J., and Kiraly, I.
 (2023) Fish Assemblages in the
 Penobscot River: A Decade after
 Dam Removal. Marine and Coastal
 Fisheries: Dynamics, Management, and
 Ecosystem Science 15:e10227. DOI:
 10.1002/mcf2.10227
 - Zydlewki, J. (2023) American Eel. Chapter (Species Essay) in "Our Maine", edited by Aram Calhoun, Mac Hunter, and Kent Redford.
- Zydlewski, J., Coghlan, S., Dillingham, C., Figueroa-Muñoz, G., Merriam, C., Smith, S., Smith, R., Stich, D., Vogel, S., Wilson, K., and Zydlewski, G. 2023. Seven dam challenges for migratory fish: insights from the Penobscot River. Frontiers in Ecology and Evolution 11:1253657.

THESES AND DISSERTATIONS

- Atkinson, Ernest J., "Optimizing Strategies To Hydraulically Plant Atlantic Salmon Eggs Based On Fry Dispersal Patterns" (2023). Electronic Theses and Dissertations. 3762.
- Heilakka, Christopher C., "Do Talus Slopes Provide Hibernacula Resources for Bats in Maine? Site Characteristics Associated With Winter Occupancy and Sampling

Design" (2023). Electronic Theses and Dissertations. 3867.

Katz, Lara S., "Integrating Environmental DNA, Traditional Fisheries Techniques, and Species Distribution Modeling to Assess Bridle Shiner Status in Maine" (2023). Electronic Theses and Dissertations. 3855.

Snyder, Shawn D., "Identification and Vulnerability Assessment of Groundwater Influenced Ecosystems in the Northeastern United States" (2023). Electronic Theses and Dissertations. 3845.

PRESENTATIONS

Alademehin, D. F. and Coghlan S. M. 2023. A
Biophysical Economic Analysis of Ice-Angling
for Panfish in Central Maine. Coordinating
Committee Meeting of the U.S. Geological
Survey, Maine Cooperative Fish, and Wildlife
Research Unit. Orono, Maine, July 12, 2023
[poster]

Alademehin, D. F. and Coghlan S. M. 2023. Can Freshwater Fisheries Provide Sustenance in an Age of Scarcity, Simplification, and Strife? A Biophysical Economic Analysis of Ice-Angling for Panfish in Central Maine. 47th Annual Meeting of the Atlantic International Chapter of the American Fisheries Society Annual Meeting. Saint John, New Brunswick, Canada, October 15, 2023 [oral].

Amador, L.G. 2023. Grazed & Unfazed: Intertidal Urchin Herbivory. Invited presentation at the Collegiate Research Webinar. May 26, 2023.

Amador, L.G., I. Haberman, A.J. Haupt. 2023. Rocky intertidal ecosystems are more resilient to large increases in herbivory. Oral Presentation at the 51st Benthic Ecology Meeting, Miami, Florida. April 28, 2023.

Berigan, L, S Clements, R Darling, A Fish, C Slezak, S McWilliams, A Roth, E Blomberg. 2023. Adapting hidden Markov models to data from small GPS transmitters. Invited oral presentation for symposium titled, Optimizing the utility of bird movement data for conservation applications. Joint annual conference of the American Ornithological

Society and the Society of Canadian Ornithologists, Aug 9, 2023, London, ON.

Brodie, R, A Roth, J Hightower, B Stewart, N
Bayly, S Wilson, A Gonzalez-Prieto. 2023.
Golden-winged Warbler winter distribution
under current and future climate and land use
change scenarios. Invited oral presentation for
symposium titled, Celebrating 20 years of
collaborative research and conservation to
recover the Golden-winged Warbler. Joint
annual conference of the American
Ornithological Society and the Society of
Canadian Ornithologists, Aug 11, 2023,
London, ON.

Brodie, R.E. 2023. "Golden-winged Warbler winter distribution under current and future climate and land use change scenarios" Invited presentation for the *Celebrating 20 years of collaborative research and conservation to recover the Golden-winged Warbler* symposium at AOS & SCO-SOC 2023 | Birds as Bridges, London, Ontario, Canada. August 11, 2023.

Brodie, R.E. 2023. Forecasting non-breeding distributions of at-risk migratory forest birds under land use and climate scenarios. Thesis proposal seminar for the Ecology & Environmental Sciences Program and the Department of Wildlife, Fisheries, and Conservation Biology at University of Maine. Orono, Maine, USA, February 13, 2023.

Clements, S., L Berigan, R Darling, A Fish, S
McWilliams, C Slezack, A Roth, E
Blomberg. 2023. Lack of evidence for
discrete migration strategies in
American woodcock suggests
potential for species' resilience.
Contributed poster to the joint annual
conference of the American
Ornithological Society and the Society
of Canadian Ornithologists, Aug 9,
2023, London, ON.

Darling, R., S Clements, L Berigan, A Fish, C Slezack, S McWilliams, A Roth, E Blomberg. 2023. American woodcock select for areas of increased night light during spring stopovers. Contributed poster to the joint annual conference of the American Ornithological Society and the Society of Canadian Ornithologists, Aug 10, 2023, London, ON.

- Dillingham, C. 2023. "Sea Lamprey and More Migratory Fishes." Invited presentation for Maine Audubon. Virtual. April 27, 2023.
- Dillingham, C. 2023. "The Seven Dam Challenges for Migratory Fishes." Presentation for the University of Maine American Fisheries Society Student Subunit. Orono, Maine. October 24, 2023.
- Dillingham, C., Blomberg, E., Frechette, D., and Zydlewski, J. (2023) Assessing passage efficacy for Alewife at a state-of-the-art fishway. 153rd Annual Meeting of American Fisheries Society, Grand Rapids, Michigan. August 20. (Author Only, Contributed).
- Dillingham, C., Frechette, D., Blomberg, E., Zydlewski, J. 2022. "Characterizing the Movements of Two Anadromous Species Through Impounded Habitat." Hybrid format oral presentation for the Department of Wildlife, Fisheries, and Conservation Biology, University of Maine, Orono, Maine. December 7, 2022.
- Dillingham, C., Frechette, D., Blomberg, E., Zydlewski, J. 2023. "Assessing Passage Efficacy for Alewife at a State-of-the-Art Fishway." In-person oral presentation at the American Fisheries Society Annual Meeting, Grand Rapids, Michigan. August 22, 2023.
- Dillingham, C., Frechette, D.,
 Zydlewski, J. 2023. "Sea Lamprey
 Interactions with Dams in the
 Penobscot River." In-person
 poster presentation at the Annual Meeting of
 the Maine Cooperative Research Unit, Orono,
 Maine. July 12, 2023.
- Dri, G. F., Blomberg, E., Hunter, M., Vashon, J., Mortelliti, A. "Tough to track: developing cost -effective monitoring protocols for track-surveys using a 16-year Lynx canadensis dataset." 2022 Maine Chapter of the Wildlife Society Meeting. University of Maine, Orono, Maine. December 2022.
- Dri, G. F., Hunter, M., Mortelliti, A. "Small choices, big movements: Effects of small mammal seed preference on woody plant range shifts." 102nd Annual Meeting of the American Society of Mammalogists & 13th

- International Mammalogy Conference, Anchorage, AK, USA. July 2023.
- Dri, G. F., Hunter, M., Mortelliti, A. "Small choices, big movements: Effects of small mammal seed preference on woody plant range shifts." College of Natural Sciences, Forestry, and Agriculture Graduate Research Awards Competition. University of Maine, Orono, Maine. February 2023.
- Eshleman, MA, A Fetterman, L Kiziuk, N Perlut, AM Roth, Z Warner. 2023. "Bobo-links: Using Motus to facilitate grassland conservation." Invited oral presentation for symposium titled, Motus Wildlife Tracking: A Cooperative Infrastructure Informing Conservation in the Northeast U.S. and Eastern Canada, 78TH Annual Northeast Fish & Wildlife Conference, May 2, 2023, Hershey, PA.
- Farrington, S.J., C. Murphy, D. Perkins, and A.H.
 Roy. 2023. Range-wide ecology, conservation, and research needs for Yellow Lampmussel.
 Northeast Aquatic Biologists Meeting, 15-17
 February 2023, Plymouth, MA. (Author Only, Contributed).
- Fedarick, J.R. 2023. "Decline of Suspended Particulates along a dense mussel assemblage in a small Minnesota stream." Presentation at the Freshwater Mollusk Conservation Society Symposium, Portland, Oregon. April 12, 2023
- Figueroa-Muñoz, G., C.A. Murphy, J. Zydlewski. 2023. Research proposal: Ecological effects of the reintroduction of anadromous Alewife (*Alosa pseudoharengus* Wilson, 1811) into coastal lakes in Maine. Presentation to the Cherryfield Community. Cherryfield, Maine.
- Filiberti, E, A Roth, E Royal, CJ Fiss, JL Larkin, D McNeil, D Raybuck, D Buehler. 2023. "NanoTags aid in estimating adult survival of Golden-winged Warblers." Invited oral presentation for symposium titled, Motus Wildlife Tracking: A Cooperative Infrastructure Informing Conservation in the Northeast U.S. and Eastern Canada, 78TH Annual Northeast Fish & Wildlife Conference, May 2, 2023, Hershey, PA.

- Filiberti, E, A Roth, E Royal, W Thogmartin, D Crawford. 2023. Estimating Golden-winged Warbler adult apparent survival based on range-wide capture-recapture data. Invited oral presentation for symposium titled, Celebrating 20 years of collaborative research and conservation to recover the Golden-winged Warbler. Joint annual conference of the American Ornithological Society and the Society of Canadian Ornithologists, Aug 11, 2023, London, ON.
- Filiberti, E. N. 2022. Research update: Goldenwinged Warbler research in Wisconsin. Invited presentation at the Wisconsin Young Forest Partnership Meeting. Zoom, December 8, 2022.
- Filiberti, E. N. 2022. Tracking the Golden-winged Warbler: Using VHF-coded technology to estimate annual survival. Invited presentation at the Southern Appalachian Golden-winged Warbler Group Fall Meeting. Zoom, October 11, 2022.
- Filiberti, E. N. 2023. Migratory marvels: Understanding Woodcock and Goldenwinged Warbler migration. Invited presentation at Downeast Audubon. Ellsworth, Maine, April 12, 2023.
- Filiberti, E. N. 2023. Tagging small birds: Tips to increase bird safety. Invited presentation for a Lotek webinar titled: Tagging Small Birds. Zoom, April 19, 2023.
- Filiberti, E. N. 2023. Tracking the Golden-winged Warbler. Invited presentation for the Aldo Leopold Audubon Society. Stevens Point, Wisconsin, May 17, 2023.
- Filiberti, E.N. 2023. 2023. "Estimating Goldenwinged Warbler adult apparent survival based on range-wide capture-recapture data. Invited presentation at the American Ornithological Society & Society of Canadian Ornithologists Joint Conference, London, Ontario. August 11, 2023.
- Filiberti, E.N. 2023. NanoTags aid in estimating adult survival of Golden-winged Warblers. Invited presentation at the 78th Annual Northeast Fish & Wildlife Conference. Hershey, Pennsylvania, May 3, 2023.

- Flye, M. Sponarski, C., Cammen, K., Daigneault, A., Frechette, D., and Zydlewski, J. "Beyond Recovery: A social-ecological approach to species recovery". Dissertation proposal seminar. Orono, Maine. February 22, 2023.
- Flye, M., Sponarski, C., and Zydlewski, J. (2023) Did changing the collaborative governance structure of Atlantic salmon in Maine work? The International Association for Society and Natural Resources (IASNR), Portland, Maine. June 11. (Author Only, Contributed).
- Flye, M., Sponarski, C., Cammen, K., Daigneault, A., Frechette, D., and Zydlewski, J. "Beyond Recovery: Regional trends in human-marine mammal conflict." United States Geological Survey's Maine Cooperative Fish and Wildlife Annual Meeting. (Poster). Orono, Maine. July 12, 2023.
- Flye, M., Sponarski, C., Frechette, D. and Zydlewski, J. (2023) Local perceptions of Atlantic salmon conservation and management in Downeast Maine. The International Association for Society and Natural Resources (IASNR), Portland, Maine. June 11. (Author Only)

Flye, M., Sponarski, C., Frechette, D., and
Zydlewski, J. "Local perceptions of
Atlantic salmon conservation and
management in Downeast, Maine."
International Association for Society
and Natural Resources Conference.
(Poster). Portland, Maine. June 12,
2023.

- Flye, M., Sponarski, C., Frechette, D., Zydlewski, J. "Local perceptions of Atlantic salmon conservation and management in Downeast, Maine." United States Geological Survey's Maine Cooperative Fish and Wildlife Annual Meeting. (Poster). Orono, Maine. July 12, 2023.
- Flye, M., Sponarski, C., Zlatich, A., and Zydlewski, J. "Collaborative Management Strategy pilot evaluation." Collaborative Management Strategy Implementation Board meeting. Virtual. January 26, 2023.

- Flye, M., Sponarski. C., Zlatich, A., and Zydlewski, J. "Did changing the governance structure of Atlantic salmon in Maine improve collaborative efficacy?" International Association for Society and Natural Resources Conference. Portland, Maine. June 13, 2023.
- Flye, M., Sponarski, C., Cammen, K., and Zydlewski, J. "Beyond Recovery: Enhancing agency preparedness for ecological and societal challenges with increasing protected species populations phase 2 update." National Marine Fisheries Service Protected Resources Board Annual Meeting. November 2, 2022.
- Hickox, E., Frechette, D., and Zydlewski, J. (2023) Upstream and downstream dam passage of adult Alewife on the St. Croix River. 153rd Annual Meeting of American Fisheries Society, Grand Rapids, Michigan. August 20. (Author Only, Contributed).
- Hickox, E., J. Zydlewski, D.
 Frechette. 2023. "Upstream and downstream dam passage of adult Alewife on the St. Croix River."
 Invited presentation at the American Fisheries Society Annual Meeting, Grand Rapids, Michigan. August 24, 2023.
- Hickox, E., J. Zydlewski, D. Frechette. 2022.

 "Alewife approach and passage at Woodland & Grand Falls Dams." Invited presentation at the International St. Croix River Watershed Board and Partners Meeting. St Andrews, New Brunswick. October 27, 2022.
- Hickox, E., J. Zydlewski, D. Frechette. 2023.
 "Alewife approach and passage at Woodland & Grand Falls Dams." Invited presentation at the International St. Croix River Watershed Board and Partners Meeting. St Andrews, New Brunswick. June 6, 2023.
- Jati, A. S., Broto, B. W., Dri, G. F., Latifiana, K., Mortelliti, A. 2023. "Factors affecting the occupancy pattern of the Togean Islands babirusa (*Babyrousa togeanensis*) in the Togean Islands, Indonesia." Presented at the 13th International Mammalogical Congress. Anchorage-USA. July 19, 2023.
- Katz, L., Coghlan, Jr., S., Kinnison, M., York, G., and Zydlewski, J. (2023) Bridle shiner distribution and habitat in Maine: A multi-

- method approach. 153rd Annual Meeting of American Fisheries Society, Grand Rapids, Michigan. August 20. (Author Only, Contributed).
- Longo, J. 2023. "Modeling patch dynamics of Bicknell's Thrush breeding habitat mosaics in harvested and non-harvested forests." Poster presentation at the American Ornithological Society conference. London, Ontario. August 9, 2023.
- Longo, J., A Roth, P Thomas. 2023. Modeling patch dynamics of Bicknell's Thrush breeding habitat mosaics in harvested and non-harvested forests. Contributed poster to the joint annual conference of the American Ornithological Society and the Society of Canadian Ornithologists, Aug 10, 2023, London, ON.
- Mensinger, M., Mortelliti, A., and Zydlewski, J. (2023) How does Atlantic salmon smolt size influence predation risk. 153rd Annual Meeting of American Fisheries Society, Grand Rapids, Michigan. August 20. (Author Only, Contributed).
- Mensinger, M.A. 2022. "Atlantic salmon smolt predation during reservoir migration in the Penobscot River, Maine." Maine Chapter of the Wildlife Society Annual Meeting, Orono, Maine. December 2022.
- Mensinger, M.A. 2023. "Atlantic salmon incur considerable predation risk during smolt migration in the Penobscot River." Maine Cooperative Fish and Wildlife Research Unit Annual Meeting, Orono, Maine. July 2023.
- Mensinger, M.A. 2023. "How does Atlantic salmon smolt size influence predation risk?" American Fisheries Society Annual Meeting, Grand Rapids, Michigan. August 2023.
- Mensinger, M.A. 2023. "Predation in the Penobscot: characterizing predation risk during downstream smolt migration." Invited presentation to the NOAA FERC Standing Committee. Remote Presentation. January 2023.
- Mensinger, M.A. 2023. "Predation risk for Atlantic salmon smolts in a modified river system." University of Maine Department of

Wildlife, Fisheries, and Conservation Biology Proposal Seminar, Orono, Maine. January 2023.

Mensinger, M.A. 2023. "Predators of the Penobscot: using tags, telemetry, and tethered prey to characterize predation risk for Maine's Atlantic salmon smolts." Invited presentation to the California Interagency Ecological Program Predation Project Work Team, Remote Presentation. January 2023.

Merriam, C., Frechette, D., Gardner, A., and Zydlewski, J. (2023) Adult Atlantic Salmon Movements and Survival in the Penobscot and Machias Rivers. 153rd Annual Meeting of American Fisheries Society, Grand Rapids, Michigan. August 20. (Author Only, Contributed).

Merriam, C; Frechette, D; Zydlewski, J. 2023. Reinstating Atlantic Salmon's Natural Spawning and Life Cycle: Movement and Survival of Adult Atlantic Salmon in Maine. American Fisheries Society; August 2023, Grand Rapids, MI [Oral]

Murphy, C.A., Zydlewski, J. Gill. 2023. Maggots: helpful or headache? Presentation to the Atlantic Salmon Ecosystems Forum. January 2023. Orono, Maine. (Presenter & Author, Contributed).

Njuguna, E., 2023 Proposal seminar "Using Citizen Science to Develop an Avian Biotic Index for the Upper Tana Watershed, Kenya" in Nutting Hall, Room 204, UMaine, April 17, 2023.

Njuguna, E., C. Murphy, C. Loftin, M. Hunter, D. Courtemanch, S. Horn, and P. Njoroge. 2022. Developing a Biotic Index for the Upper Tana Watershed, Kenya, using Community Science. Annual Meeting of the Association of Field Ornithologists, Plymouth, MA, 17-21 October. (Author Only)

Roth, A, R Bennett. 2023. Twenty years of achievements by the Golden-winged Warbler Working Group. Invited oral presentation for symposium titled, Celebrating 20 years of collaborative research and conservation to recover the Golden-winged Warbler. Joint

annual conference of the American Ornithological Society and the Society of Canadian Ornithologists, Aug 11, 2023, London, ON.

Roth, AM, E Filiberti, C Kondrat, D Raybuck. 2023. "Tagging small birds." Invited webinar for Lotek. Apr 19, 2023.

Roth, AM, N. Perlut, M. Eshleman, A. Fetterman, and L. Kiziuk. 2022. "Fall migration timing

and strategies for Bobolinks in the Northeast US." Invited oral presentation for a symposium I coorganized titled, "Applications of the Northeast Motus Network in bird research and conservation" at the centennial meeting of the Association of Field Ornithologists, Oct 11, 2022, Plymouth, MA.

Royal, E, A Smith, D Crawford, W Thogmartin, A Roth. 2023. Integrating spatially explicit trends and demographic data to assess drivers of Golden-winged warbler population change. Invited oral presentation for symposium titled, Celebrating 20 years of collaborative research and conservation to recover the Goldenwinged Warbler. Joint annual conference of the American Ornithological Society and the Society of Canadian Ornithologists, Aug 11, 2023, London, ON.

Smith, R., C. Murphy and J. Zydlewski. 2023. How many Atlantic Salmon smolts could a Smallmouth Bass eat in a section of the Penobscot River? American Fisheries Society 153rd Annual Meeting, Grand Rapids, Michigan, USA. August, 2023 [oral].

Smith, R., Murphy, C., and Zydlewski, J. (2023)
Bioenergetics model to estimate predation risk of juvenile Atlantic Salmon by Smallmouth
Bass in the Weldon Headpond, Maine. 153rd
Annual Meeting of American Fisheries
Society, Grand Rapids, Michigan. August 20. (Author Only, Contributed).

Snyder, S. 2023. Identification of Groundwater Influenced Ecosystems. Maine Department of Inland Fisheries and Wildlife, Fisheries Division Annual Meeting, 13 September, Millinocket, ME.

Snyder, S., C.S. Loftin, A.S. Reeve. 2023. Vulnerability assessment of groundwater

- influenced ecosystems in the northeastern United States. Northeast Association of Fish and Wildlife Agencies, 30 April- 2 May, Hershey, PA.
- Stupik, A, P. Kamath, S. Morano, L. Kantar. 2022. "Seasonal moose habitat use and overlap in the context of winter tick." Seasonal moose

habitat use and overlap in the context of winter tick." Poster presentation at the Maine Wildlife Society Annual Meeting in Orono, Maine. December 8, 2022.

Stupik, A, P. Kamath, S. Morano, L. Kantar. 2023. "Seasonal moose habitat use and overlap in the context of winter tick." Oral presentation at the Northeast Association of Fish and Wildlife Agencies Conference, Hershey, Pennsylvania." May 2, 2023.

- Stupik, A, P. Kamath, S. Morano, L. Kantar. 2023. "Seasonal moose habitat use and overlap in the context of winter tick." Seasonal moose habitat use and overlap in the context of winter tick." Poster presentation at the North American Moose Conference in Grand Portage, Minnesota. May 22-26, 2023.
- Vogel, S.K. CRU Program Review and Survey Overview. [oral, invited] Cooperative Fish and Wildlife Research Units Program All-hands Meeting. February 28, 2023. Tampa, FL.
- Vogel, S.K., Loftin, C., Zydlewski, J.D.
 Collaborative networks within the CRU
 program. [oral, invited] Atlantic International
 Chapter of the American Fisheries Society
 Annual Conference. September 18, 2022.
 Newry, ME.
- Vogel, S.K., Loftin, C., Zydlewski, J.D. Collaborative networks within the CRU program. [oral, invited] American Fisheries Society Annual Conference. August 23, 2022. Spokane, WA.
- Yen I. 2022. "Individual trait determinants of Borrelia burgdorferi infection in Peromyscus mice." Presentation given at the Maine Chapter of The Wildlife Society Fall Meeting and Wildlife Research Symposium. Orono, ME, USA. December 2, 2022.

- Yen I. 2023. "How Small Mammal Personalities May Shape Forests Under Changing Climates." Invited presentation at the Newton Conservators' Webinar. Online. June 7, 2023
- Yen I. 2023. "How the Personalities of Small Mammals Shape the Growth of Forests." Invited presentation at the York County Audubon. Wells, ME. October 24, 2023.

Yen I. 2023. "Novel resources and naïve populations: Effects of small mammal personality on dispersal of *Quercus* seeds." Presentation given at the 13th International Mammalogical Congress. Anchorage, AL. July 19, 2023.

- Zydlewski, J. (2023) Aquaculture and fish conservation. Council of the Atlantic Salmon Federation, Brewer, Maine, April 22. (Presenter & Author, Invited).
- Zydlewski, J. (2023) Aquaculture and fish conservation. Down East Salmon Federation, Machias Maine, April 6. (Presenter & Author, Invited).
- Zydlewski, J. (2023) Are there too many alewife? Augusta DEP Water Conference, Invited Plenary, Brunswick Maine, April 19 (Presenter & Author, Invited).

WORKSHOPS

- Dillingham, C. 2022. Migratory Fish Ecology. Presentation at 2022 Blackman Stream Children's Day, Penobscot Indian Nation, Workshop. Bradley, Maine. May 19, 2022.
- Dillingham, C. 2023. Migratory Fish Ecology. Presentation at 2023 Blackman Stream Children's Day, Penobscot Indian Nation, Workshop. Bradley, Maine. May 16, 2023.
- Dillingham, C. 2023. Tools for Radio and PIT Telemetry. Presentation at the Tools of the Trade workshop, University of Maine American Fisheries Society Student Subunit, Workshop. Orono, Maine. March 7, 2023.

AWARDS, HONORS, AND APPOINTMENTS

- Alademehin, D. F. and Coghlan S. M. 2022.

 NED-AFS Soggy Boot award for most entertaining presentation. "Can Freshwater Fisheries Provide Sustenance in an Age of Scarcity, Simplification, and Strife? A Biophysical Economic Analysis of Ice-Angling for Panfish in Central Maine." 47th Annual Meeting of the Atlantic International Chapter of the American Fisheries Society Annual Meeting. Saint John, New Brunswick, Canada, October 15, 202.
- Dri, G.F. 2023 Chase Distinguished Research Assistantship Recipient, University of Maine
- Dri, G.F. 2023. American Society of Mammalogists Student Travel Award
- Fedarick J.R., 2023. Freshwater Mollusk Conservation Society Student Travel Award, April 2023.
- Figueroa-Munoz, G. 2023. Horace Bond Graduate Student Award, University of Maine, 2023.
- Goldspiel, H.B. Exploring the capacity of eDNA for studying cryptic salamanders and vernal pool biodiversity in Maine. Maine Association of Wetland Scientists Research Stipend Award.
- Smith, R. 2023. American Fisheries Society. August 21, 2023. Smith received the Skinner Award.

TELEVISION, RADIO, AND NEWSPAPER INTERVIEWS AND ARTICLES

Dillingham, C. 2023. Featured in an article by Maine Audubon entitled "Bangor students see things from a salmon's eye view," by Melissa Gallagher. May 2, 2023. https://

- maineaudubon.org/news/bangor-students-see -things-from-a-salmons-eye-view/
- Dri, G.F. published an article in *Maine TREE* newsletter entitled "Reading Trees: Are small mammals able to predict seed densities in the Maine woods?" February 2023.
- Njuguna, E. and D. Courtenmanch 2022. Quoted in an article titled "What Birds Can Tell Us About Conservation: A TNC volunteer and a Kenyan student are applying a novel approach to measuring river health.," by The Nature Conservancy in this Article https://www.nature.org/en-us/about-us/where-wework/united-states/maine/stories-in-maine/birds-measuring-river-health/.December 07, 2022.
- Yen I. 2022. was interviewed in a podcast by Boston's NPR news station WBUR entitled "Lazy foxes, bold mice: How wildlife personalities shape the world," by Dean Russell and Ben Brock Johnson. October 14, 2022.
- Yen I. 2022. was interviewed in an article in *The New York Times* entitled "Meet the Mice Who Make the Forest," by Brandon Keim. November 25, 2022.
- Yen I. 2023. was interviewed in an article in the Georgia Wildlife Federation newsletter entitled "Secret Life of S'mammals," by JT Pynne. March 3, 2023.